

R-2508 COMPLEX USER'S HANDBOOK







January 5 2010

R-2508 Complex User's Handbook

Table of Contents

1.0	Introductioniv
2.0	R-2508 Complex Description and Use2-1
2.1	R-2508 Complex Airspace Description2-1
2.2	Type of Activity within Work Areas2-5
2.3	Non-Military Activity within the Complex2-5
2.4	Sensitive Areas2-7
2.5	Cautions in Using the Complex2-12
3.0	R-2508 Management and Control3-1
3.1	Airspace Management3-1
3.2	Controlling Agency3-2
3.3	Using Agencies3-2
4.0	General Operating Procedures for R-2508 Complex4-1
4.1	General Complex Information4-1
4.2	The Scheduling Process4-5
4.3	Complex Scheduling Agencies4-8
4.4	Special Activities4-10
4.5	Scheduling Special Activities4-10
4.6	Scheduling Large-Scale Exercises4-17
4.7	Unmanned Aerial System (UAS)4-18
4.8	Flight Planning4-19
5.0	R-2508 Flying Procedures5-1
5.1	Flying Procedures5-1
5.2	Special Considerations5-8
6.0	Operating Procedures for R-2508 Major Work Areas6-1
6.1	Isabella MOA/ATCAA6-1
6.2	Owens MOA/ATCAA6-8
6.3	Saline MOA/ATCAA6-9
6.4	Panamint MOA/ATCAA
7.0	Operating Procedures for Peripheral MOAs/ATCAAs7-1
7.1	Bakersfield (MOA and ATCAA)7-1
7.2	Barstow (MOA and East & West ATCAAs)7-2
7.3	Bishop (MOA)7-3

7.4	Buckhorn (MOA and ATCAA)	7-4
7.5	Daggett Shelf	7-4
7.6	Deep Springs (ATCAA)	7-5
7.7	Porterville (MOA and ATCAA)	7-5
7.8	Shoshone (MOA & North / South ATCAAs)	7-6
8.0	Operating Procedures for Individual Ranges / Restricted Areas	8-1
8.1	R-2502N, R-2502E, National Training Center, Fort Irwin	8-1
8.2	R-2505, Naval Air Warfare Center, Weapons Division, China Lake	8-5
8.3	R-2506, Naval Air Warfare Center, Weapons Division, China Lake	8-8
8.4	R-2524, Naval Air Warfare Center, Weapons Division, China Lake	8-8
8.5	R-2524, Superior Valley Tactical Training Range, Naval Air Warfare Cente	er,
	Weapons Division, China Lake	8-10
8.6	R-2515, Air Force Flight Test Center, Edwards AFB	8-13
App	endix A: Glossary of Abbreviations, Acronyms, and Terms	A-1
App	endix B: Large Scale Exercise Planning Checklist	B-1
B.1	At Least 30 Calendar Days from Operations	B-1
B.2	At 14 Calendar Days from Operations	B-3
B.3	At 3 Working Days from Operations	B-3
B.4	At 1 Working Day from Operations	В-3
App	endix C: Mission Planning Checklist	C-1
Δnn	endix D: R-2508 Situation Report	D-1

1.0 Introduction

This handbook prescribes policy and standard operating procedures for all aircrews operating in the R-2508 Complex.

This handbook dated: January 5 2010 is the current handbook.

Recommended changes should be forwarded to:

R-2508 Central Coordinating Facility

Message: 2508CCF EDWARDS AFB CA//
Telephone: DSN 527-2508; (661) 277-2508

Fax: DSN 527-4798; (661) 277-4798

100 E. Sparks Dr. E-mail: 2508CCF@edwards.af.mil

Edwards AFB, CA 93524-8090

R2508 complex information available online at: http://www.edwards.af.mil/r-2508.asp

For CAC Card holders, all consolidated information, forms, and documents (Daily Brief Sheet, 24 Hour Schedule, User's brief, Etc.) can be found at: https://afkm.wpafb.af.mil/community/views/home.aspx?Filter=MC-OP-00-08 this information is updated real time.

2.0 R-2508 Complex Description and Use

This chapter provides general overview information for the R-2508 Complex, including:

- A description of the R-2508 Complex airspace
- A list of typical activities that occur within the Complex
- Descriptions of non-military activity within the Complex
- Descriptions of sensitive areas within the Complex
- Cautions in using the Complex

2.1 R-2508 Complex Airspace Description

The R-2508 Complex includes all the airspace and associated land presently used and managed by the three principal military activities in the Upper Mojave Desert region:

- Air Force Flight Test Center (AFFTC), Edwards Air Force Base (AFB)
- National Training Center (NTC), Fort Irwin
- Naval Air Warfare Center Weapons Division (NAWCWD), China Lake

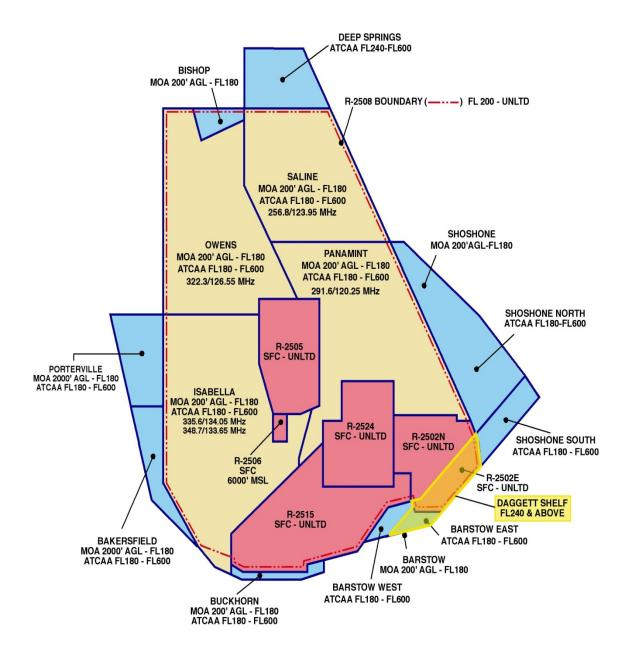
The R-2508 Complex is composed of internal restricted areas; Military Operations Areas (MOAs), Air Traffic Control Assigned Airspace (ATCAAs) areas, and other special airspace (see Figure 2-1).

2.1.1 Internal Restricted Areas

Restricted area R-2508 extends from FL200 upward to unlimited and is shared-use airspace. Individual restricted areas within R-2508 include R-2502N, R-2502E, R-2505, R-2506, R-2515, and R-2524. These internal restricted areas have vertical dimensions of surface to unlimited, except for R-2506, which extends from surface to 6,000 feet MSL.

Entry to these areas requires prior approval from the designated using agency.

The internal restricted areas are "owned" by individual military agencies, which may release those areas—in their entirety or in part—by establishing an overflight altitude for FAA/DoD joint use. The released airspace becomes part of the basic R-2508 Complex.



B1390.04

Figure 2-1. Overview of R-2508 Complex Airspace.

2.1.2 Military Operations Areas (MOAs) and Air Traffic Control Assigned Airspace (ATCAA)

The Military Operations Areas (MOA) and Air Traffic Control Assigned Airspace (ATCAA) areas (see Figures 2-1 and 2-2) combine with R-2508 (see Figure 2-1) to form the four major work areas:

- Isabella
- Owens
- Saline
- Panamint

This creates working airspace from 200 feet AGL and up, throughout the entire R-2508 Complex. Isabella, Saline, and Panamint work areas have peripheral areas made up of MOA and/or ATCAA airspace that increases the size of the usable airspace.

2.1.3 Other Airspace

Other airspace includes the Daggett Shelf and the R-2515 Golden Triangle.

The Daggett Shelf (see highlighted portion of Figure 2-1) was established by a Letter of Agreement to provide the FAA relief control of IFR traffic through the Daggett/Hector corridor. The Daggett Shelf, along with Shoshone South ATCAA airspace, remains under LA ARTCC control until Joshua Approach requests and receives control.

The Golden Triangle (see Figure 8-5) is a portion of R-2515 that extends north of the westerly extension of the southern boundary of R-2524.

Coordinates for the Golden Triangle:

```
Beginning at 35°27'40"N/117°26'03"W; thence direct 35°15'56"N/117°26'03"W; thence direct 35°15'56"N/117°43'41"W; thence to the point of beginning.
```

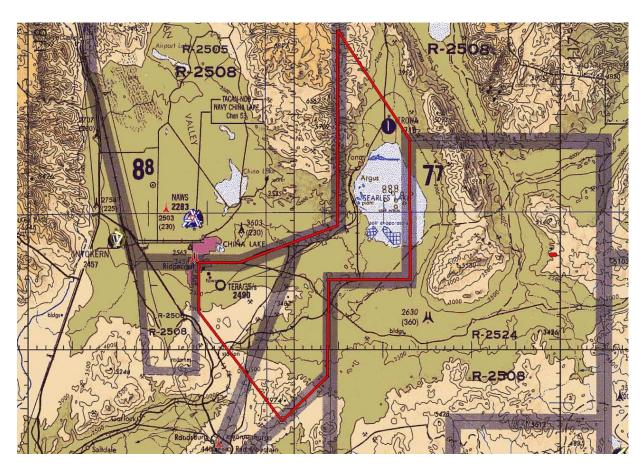
The Trona Controlled Firing Area (CFA) is used for free flight weapon systems transiting from launch areas within R-2505 to target areas within R-2524 and from launch areas within R-2524 to target areas within R-2505. The CFA encompasses an area between R-2505 and R-2524. Boundaries:

```
Beginning at 35°37'30"N/117°35'33"W; thence direct 35°40'30"N/117°25'03"W; thence direct 35°36'00"N/117°16'55"W; thence direct 35°27'40"N/117°26'03"W; thence to the point of beginning.
```

Altitudes: 3,000 ft AGL to but not including FL200

The Trona Corridor (fig 2-2) is used for launching of free flight weapon systems FL200 and above. Additionally, real time transition of Unmanned Aerial System/s (UAS's) FL180 and above between R-2505 and R-2524. The Corridor may be scheduled and used in conjunction with the Trona CFA. The Trona Corridor encompasses an area between R-2505 and R-2524. Boundaries:

```
Beginning at 35°47′50″N/117°16′52″W; thence direct 35°35′58″N/117°16′52″W; thence direct 35°35′58″N/117°26′13″W; thence direct 35°27′44″N/117°26′13″W; thence direct 35°23′58″N/117°31′20″W; thence direct 35°33′14″N/117°40′42″W; thence direct 35°37′25″N/117°40′45″W; thence direct 35°37′25″N/117°36′10″W; thence direct 35°40′36″N/117°25′01″W; thence direct 35°57′12″N/117°25′03″W; thence to point of beginning.
```



2-2 Trona Corridor

2.2 Type of Activity within Work Areas

Typical operations within the R-2508 Complex include:

- Aircraft research and development in all stages of flight
- Operational weapons test and evaluation flights
- Student pilot training
- Air combat maneuvering (ACM) and proficiency flights
- Civilian test aircraft in direct support of DoD and/or defense testing

Test operations must remain flexible and airspace requirements are not entirely predictable. Therefore, to best use the available airspace, participating aircraft operating in R-2508 Complex shared-use airspace are not given exclusive use of the airspace and are considered to be operating under concurrent operations.

Participating aircraft must accept radar traffic advisories and use the "see-and-avoid" principle to avoid interfering with the missions of other aircraft.

2.3 Non-Military Activity within the Complex

Activity within the R-2508 Complex is not limited to scheduled aircraft. Private civilian operations also occur as follows:

2.3.1 General Aviation

General aviation aircraft fly unrestricted in accordance with Visual Flight Rules (VFR) within the R-2508 Complex MOAs below FL180. Figure 2-4 shows the most common and heavily flown routes.

2.3.2 Hang Gliding / Ultralight / Parachuting

Hang glider operations are conducted along the Sierra Nevada Mountain Range, along the west and northeastern shoreline of Owens Dry Lake, throughout the Owens Valley, and north along the Inyo Mountain Range to Bishop, California.

Ultralight activity is also popular in many areas throughout the R-2508 Complex MOAs. This activity is primarily concentrated around towns and civil airports within the R-2508 Complex.

California City Airport is also used for parachute activities from surface to 17,500 feet MSL by private parachute clubs and occasionally DoD aircraft.

2.3.3 Sailplane

Sailplane activities are conducted daily from the Tehachapi Mountain Valley, Lone Pine, Independence, Rosamond, Mojave, California City, and Inyokern airports.

A sailplane Wave Camp (see Figure 2-3) is charted in the Isabella MOA and can be scheduled for use whenever soaring conditions permit.

During the Wave Camp, sailplane operations can be extremely heavy in the vicinity of Mojave and California City Airports due to the launch and recovery of flights to/from the airports transiting to/from the operating areas. Normally, the heaviest concentration of sailplane operations can be expected along and east of the Sierra Nevada Mountains from Tehachapi Pass to the mouth of Lone Tree Canyon (13 NM northeast of Tehachapi Pass).

- Sailplane operations below FL180 are concentrated, but not confined, in the Isabella MOA, and will remain clear of all internal restricted areas.
- Sailplane operations FL180-FL500 are required to have an operating Mode C transponder and maintain two-way radio contact with Joshua Approach.

Coordinates for the Wave Camp area:

Beginning at 35°09'N/118°01'W (California City Airport)

thence direct 35°03'N/118°09'W (Mojave Airport)

thence direct 35°06'N/118°18'W (Highway 58/Tehachapi Pass)

thence direct 35°14'N/118°05'W (mouth of Lone Tree Canyon)

thence direct to the point of beginning.

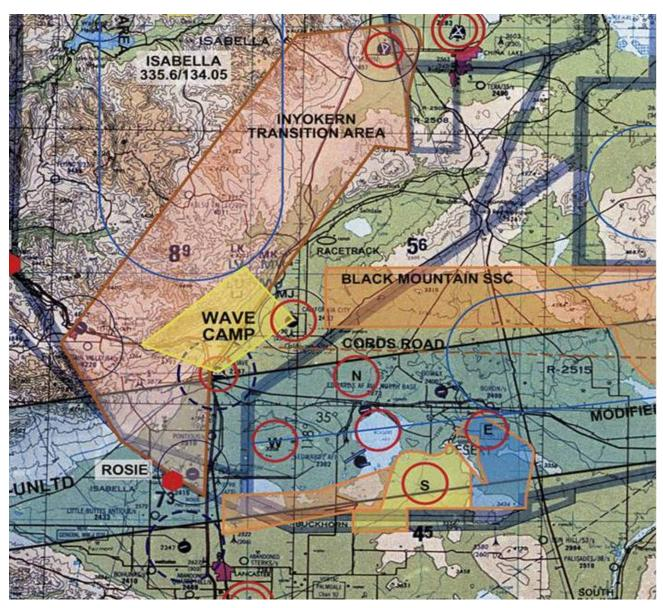


Figure 2-3 Wave Camp area.

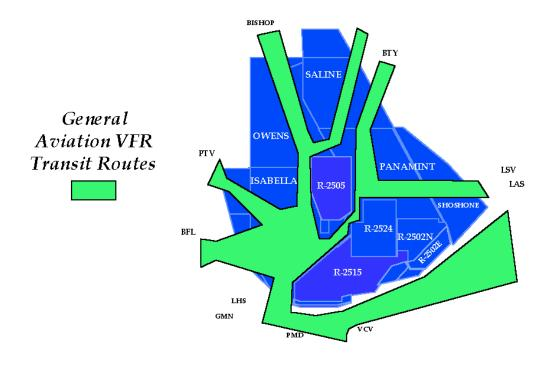


Figure 2-4 General Aviation VFR Transit Routes

2.3.4 Land Management Agency Operations

Land Management Agency helicopters and fixed-wing aircraft operate in the R-2508 Complex, primarily in the western portions of Isabella and Owens, and also in the Panamint and Death Valley areas.

- Administrative support aircraft operations are normally 1,500 feet AGL and below.
- Actual fire fighting and associated support operations will normally be conducted within a Temporary Flight Restriction (TFR) (14CFR PART 91.137) NOTAM area within a defined area and altitude block.
- However, aircraft operations to/from staging bases <u>may occur outside</u> the NOTAM areas.

2.4 Sensitive Areas

The military mission within the R-2508 Complex has long enjoyed the support of the population that lives beneath the R-2508 Complex airspace. This support is essential to DoD's effort to preserve the R-2508 Complex for future military use.

Occasional sonic booms and noise complaints relating to flight over sensitive areas (small towns, airports, and recreation areas; see (Figure 2-7) can have a negative affect on the DoD/civilian community relationship.

NOTE: Aircrews must adhere to Federal Air Regulation (FAR) and DoD rules pertaining to supersonic operations, endangerment of private property, and annoyance to civilians.

Areas of concern include:

- Overflight of National Parks and Wilderness Areas
- Overflight of populated areas and the Owens Valley
- Overflight of private commercial activities

2.4.1 Overflight of National Parks/Wilderness Areas

Low-flying aircraft over National Parks and Wilderness areas is an extremely sensitive issue. Noise complaints in these areas gain National Attention. The Joint Policy Planning Board (JPPB) members are directly involved when violations occur.

Sequoia and Kings Canyon National Parks (SEKI). All participating aircrews operating within the Complex over the Sequoia and Kings Canyon National Parks in the western Owens work area, maintain an altitude of flight level FL180 or above unless that area is specifically scheduled in accordance with current established procedures through the Central Coordinating Facility (CCF). All participating units requesting the airspace below FL180 over SEKI in the western Owens work area shall schedule that work area in advance with the CCF in accordance with current procedures. Unscheduled operations below FL180 over SEKI are authorized at anytime for safety of flight considerations. At no time will any participating aircraft descend below 3,000 ft AGL within the boundaries of SEKI except in an emergency situation. Lateral separation from SEKI is 3000 feet.

Death Valley National Park, Domeland, and John Muir Wilderness Areas.

All aircrews SHALL maintain a minimum altitude of 3,000 feet AGL and a lateral distance of 3,000 feet (approximately ½ mile) from Death Valley National Park (1977 Park Boundaries), Domeland, and John Muir Wilderness Areas (see Figures 2-5 and 2-6).

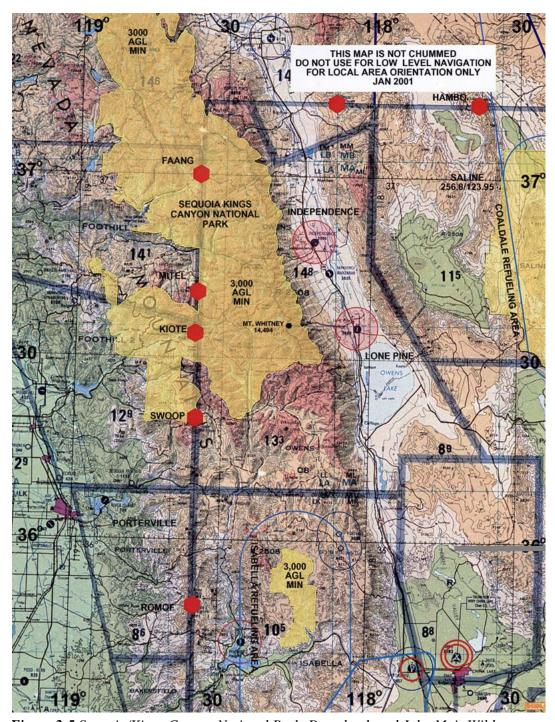


Figure 2-5 Sequoia/Kings Canyon National Park, Domeland, and John Muir Wilderness areas

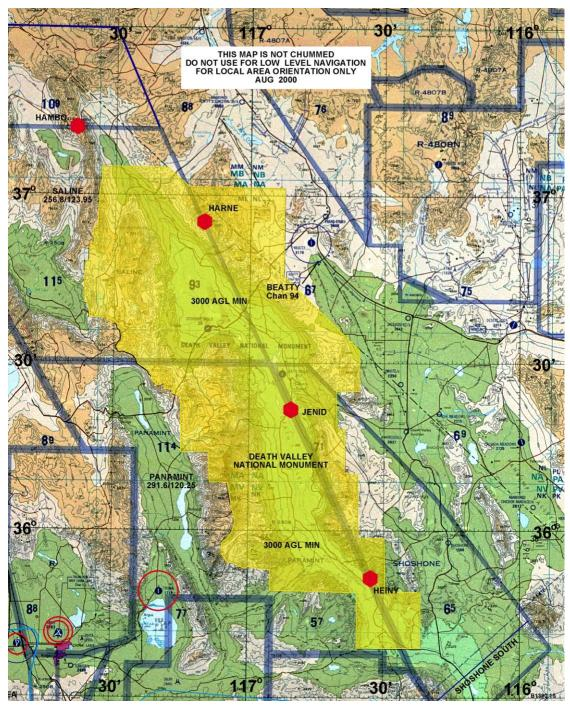


Figure 2-6 Death Valley National Monument.

NOTE: Exclusion of the MOA airspace above Death Valley National Park and Domeland Wilderness Area applies to the 1977 contours of the former National Monument and Wilderness Area. This difference in affected airspace may not be accurately reflected in sectional charts. Contact CCF if you have further questions.

2.4.2 Overflight of Populated Areas

R2508 flights shall be conducted so that a minimum of annoyance is experienced by persons on the ground. It is not enough for the pilot to be satisfied that no person is actually endangered. **Definite and particular effort shall be taken to fly in such a manner that the individuals do not believe they or their property are endangered.** All communities within the R-2508 Complex are considered "noise sensitive areas". Noise sensitive areas **shall be avoided by 3000' AGL.** The only exception to the 3000' restriction is while operating on an approved test plan. Noise sensitive areas (see Figure 2-7) include:

• Lone Pine

• Independence

Johannesburg

• Trona

Olancha

Red Mountain

Kernville

Randsburg

Lake Isabella

Inyokern

• Tehachapi

• Ridgecrest

Keeler

Mojave

• Stovepipe Wells

Onyx

• Weldon

- Aircrews should avoid conducting ACM activities over towns, especially in the Owens Valley. Even though the ACM activity may be at legal altitudes, such activity over towns should be avoided.
- Avoid low-level flight over any obviously inhabited area.
- Recreational use near these communities and along the Kern River is highest during the summer months. Aircrews should anticipate increased sensitivity to operations near these areas.

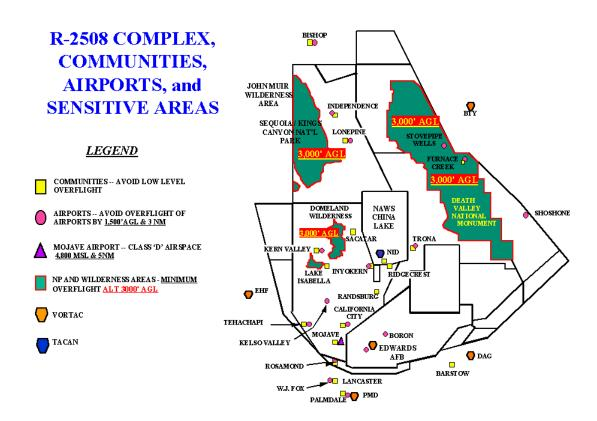


Figure 2-7 R-2508 Complex Communities, Airports, and Sensitive Areas

2.4.3 Overflight of Private Commercial Activities

Aircrews should be aware of private commercial activities that occur within the R-2508 Complex. These include:

- **Private hunting club:** The official duck hunting season runs between October and January during the birds' southern migration. A hunting club on Little Lake (35°57'N/117°54'W), a migratory stop, private hunting activity. Aircrews should be alert for dangers of bird strikes transiting low-level through this area during hunting season. In addition, beware of increased bird activity within 1 hour of sunrise and sunset from October to March.
- Randsburg Gold Mine: A gold mine operated at Randsburg (35°21'30"N/117°36'45"W) conducts blasting with a vertical hazard footprint up to 400 feet AGL. Blasting is scheduled daily between 1400(L) and 1700(L).
- **Panamint Gold Mine:** A gold mine located in the Panamint Valley, approximately 7 mines south of Ballarat (35°36'17"N/117°11'09"W) conducts daily blasting from 1600–1730 (L). Flyrock hazard to indeterminable altitudes. Avoid direct overflight during blasting periods.

2.5 Cautions in Using the Complex

Low observable platforms (i.e., F-22 and B-2) conduct flight tests throughout the R-2508 Complex. During these missions, it is critical these aircraft not be used as targets for any ground, airborne, or space-based sensors or emitters. If any device inadvertently tracks these aircraft, the resulting data is classified and must be properly safeguarded.

After flight, immediately report the incident to the Edwards AFB Command Post (DSN 527-3040) for disposition of data and debriefing instructions.

Any person that discusses information relating to sensor effectiveness in acquiring, tracking, and targeting these aircraft with anyone other than the person assigned to investigate the incident may violate Federal and DoD regulations and policy for the protection of classified information in Special Access Required (SAR) programs.

3.0 R-2508 Management and Control

This chapter discusses the responsibilities for the management of R-2508 airspace.

3.1 Airspace Management

Airspace management for the R-2508 Complex is organized into three groups:

- R-2508 Joint Policy and Planning Board
- R-2508 Complex Control Board
- R-2508 Central Coordinating Facility

3.1.1 R-2508 Joint Policy and Planning Board

Management of the R-2508 Complex falls under the R-2508 Joint Policy and Planning Board (JPPB). The JPPB was founded in 1975 under direction of the Joint Logistics Commanders and approved by the respective Service Chiefs and the Office of the Secretary of Defense.

JPPB members are the Commanders of:

- Naval Air Warfare Center, Weapons Division (NAWCWD), China Lake
- Air Force Flight Test Center (AFFTC), Edwards AFB
- National Training Center (NTC), Fort Irwin

The mission of the JPPB is to:

- Enhance and preserve R-2508 Complex bases, ranges, and special-use airspace
- Increase the Department of Defense (DoD) capability for research, development, test, and evaluation (RDT&E) of aircraft and weapons systems

The JPPB preserves an area for operational training and readiness of DoD-sponsored activities, establishes broadband operational policy, and is the approval authority for all matters in the joint management and control of military activities within the Complex.

3.1.2 R-2508 Complex Control Board

The R-2508 Complex Control Board (CCB), established in 1975, is comprised of individuals directly representing their respective JPPB Commander. The mission of the CCB is to supervise management of the R-2508 Complex.

The CCB assists the JPPB Commanders by:

- Advising and assisting in the conduct of JPPB matters
- Establishing policies for Complex user operations—including areas and hours of operation, communication procedures, and mission profiles—designed to promote optimum safety for all users
- Formulating a unified position on R-2508 Complex airspace matters of mutual interest

3.1.3 R-2508 Central Coordinating Facility

The Central Coordinating Facility (CCF), under direction of the CCB, is the managing and scheduling authority for R-2508 Complex shared-use airspace. Within the policy, scope, and

limitations set by the CCB, the CCF has autonomous authority for the R-2508 Complex shareduse airspace when the Complex is scheduled and activated for military use. Responsibilities include:

- Acting as the single point for coordination of R-2508 Complex activities with High Desert TRACON and other ATC/mission control facilities, and release and recall of R-2508 Complex airspace
- Managing, documenting, and reporting, on a scheduled and real-time basis, airspace utilization and mission requirements of all military and civilian users in the R-2508 Complex
- Conducting unit/user/pilot briefings to ensure compliance with existing policies, procedures, rules and regulations, and other written agreements
- Monitoring Complex user mission requirements and advise procedures to ensure compliance with existing policies, rules, regulations, and written agreements
- Managing R-2508 Complex administrative requirements, facilities, equipment, projects, Operations and Maintenance (O&M) budget
- Administration of the R-2508 Complex Website
- Managing the R-2508 Complex Noise Complaint and SITREP programs

3.2 Controlling Agency

High Desert Terminal Radar Approach Control (TRACON), call sign "Joshua Approach," is a FAA Air Traffic Control Facility and the controlling agency for the R-2508 Complex. Responsibilities include:

- Providing traffic advisory service and boundary calls to the extent possible to all aircraft operating within the R-2508 Complex, depending on higher priority duties of the controller
- TRACON does not provide separation services to aircraft operating within the R-2508 Complex; operations in Complex airspace are on a "see-and-avoid" basis.
- Providing ATC services to non-participating IFR aircraft transiting the R-2508 Complex with respect to known activities on a non-interference basis

3.3 Using Agencies

Internal restricted areas within the R-2508 Complex (R-2502N, R-2502E, R-2505, R-2506, R-2515 and R-2524) are scheduled and controlled by their respective designated Using Agencies. See Chapter 7 for scheduling and operating procedures for internal restricted areas

4.0 General Operating Procedures for R-2508 Complex

This chapter discusses general operating procedures relating to all work areas, including:

- 4.1 General Complex Information
- 4.2 The Scheduling Process
- 4.3 Complex Scheduling Agencies
- 4.4 Special Activities
- 4.5 Scheduling Special Operations
- 4.6 Scheduling Large-Scale Exercises
- 4.7 Unmanned Aerial System (UAS)
- 4.8 Flight Planning Requirements

4.1 General Complex Information

The Joint Policy and Planning Board (JPPB) is chartered by DoD to act as the overarching and policy body for the R-2508 Complex. All JPPB sponsored units operating within the R-2508 Complex shall receive an annual R-2508 Complex briefing on Complex Operations and Procedures from the R-2508 Central Coordinating Facility (CCF) or their sponsoring JPPB Commander (e.g. Navy/Marine Corps units are sponsored by the Commander, NAWCWD). The R-2508 brief will address scheduling procedures; safety concerns, and overflight sensitivities. Annual briefings are normally conducted in March and April each year. Additionally, CCF provides airspace briefings for special/large scale operations on an as needed basis.

Commanders of units flying in the R-2508 Complex are responsible for ensuring their aircrews are briefed annually on R-2508 Complex procedures

- Users include participating aircraft transiting the airspace to installations located within the R-2508 Complex.
- Civilian aircrews operating under an R-2508 Complex Letter of Agreement (LOA) are required to comply with the briefing requirements and operating procedures defined herein, except as modified by the terms of the LOA.
- Any JPPB sponsored unit that hosts a transient unit will be responsible for that transient unit's compliance with R-2508 Complex Operations and Procedures.
- Only JPPB sponsored activities that have received the annual R-2508 Complex brief will be allowed to schedule missions in the Complex.

The R-2508 Complex is comprised of Restricted Areas, Military Operations Areas (MOAs) and Air Traffic Control Assigned Airspace (ATCAAs).

MOAs: The four main MOA work areas—Isabella, Owens, Saline, and Panamint—have a minimum altitude boundary of 200 feet AGL (see Figure 2-1).

- MOAs **DO NOT** include airspace below 1,500 feet AGL within 3 miles of any charted airport, except for Mojave Airport's Class D airspace (4,800 feet MSL within a 5 NM radius, excluding the airspace east and parallel to a line ½ mile west of R-2515).
- Portions of these major work areas are located over Sequoia/Kings Canyon National Parks, John Muir and Domeland Wilderness Areas, and Death Valley National Park; (see Figures 2-5 & 2-6) where the lower limit of the MOA is 3,000 feet AGL.

NOTE: Exclusion of MOA airspace about the Death Valley National Park and Domeland Wilderness Area applies to the 1977 contours of the former National Monument and Wilderness Area. This difference in affected airspace may not be accurately reflected in Sectional Charts. Refer to Figures 2-5 & 2-6 in Section 2.0 and contact CCF for more information.

<u>CAUTION:</u> The Owens MOA does not include the airspace that is designated as Bishop MOA (Figures 4-1 and 4-2). Aircrews must be aware of this boundary difference to prevent spillouts into Oakland Air Route Traffic Control Center (ARTCC) airspace.



B1390.05

Figure 4-1. Military Operations Areas (MOAs).

ATCAAs: The ATCAAs (Figure 4-2) are used to fill the airspace gap between the top of the MOAs (FL180) and the base of R-2508 (FL200). When R-2508 is not activated, the ATCAAs may extend upward to FL600. ATCAAs are also located above the peripheral MOAs, outside the lateral boundaries of R-2508, to provide additional work areas up to FL600 for segregation of military operations from IFR traffic.

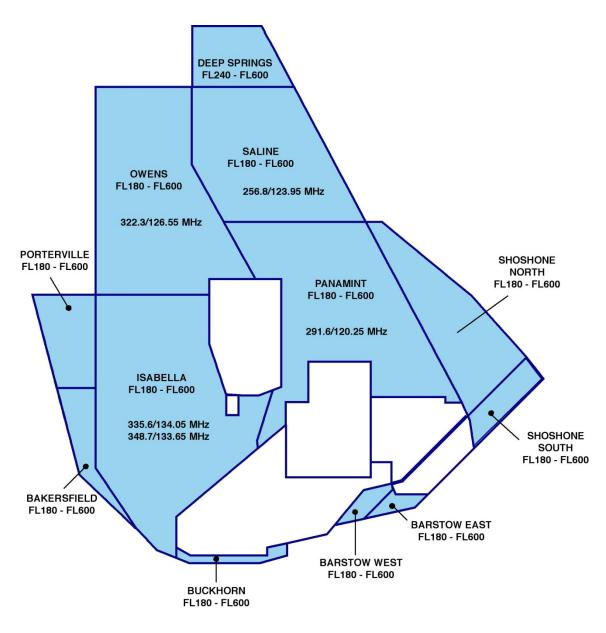


Figure 4-2. Air Traffic Control Assigned Airspace (ATCAAs).

B1390.06

4.1.1 R-2508 Core Hours of Operations

Core hours of operation for the R-2508 Complex are (0630 – 2230) Mon – Fri, (0800 –1600) Sat - Sun. Core hours are defined as hours of operation that includes Air Traffic Advisories by Joshua Approach while operating within R-2508 on a Complex clearance. Aircrews are requested to schedule within the core hours.

4.2 The Scheduling Process

R-2508 Complex scheduling requirements apply to all Complex flight activities, including special operations and large-scale exercises.

CCF is the designated airspace management and scheduling authority for the R-2508 Restricted Area, Military Operations Areas (MOAs), and Air Traffic Control Assigned Airspace (ATCAAs). CCF coordinates mission requirements of all R-2508 Complex users to ensure optimum airspace utilization and safety.

NOTE: Military units requiring use of R-2508 Complex airspace must comply with scheduling requirements established in OPNAVINST 3710.7, AFI 13-201, U.S. Army AR 95-50, FLIP, and this User's Handbook.

4.2.1 Airspace Scheduling

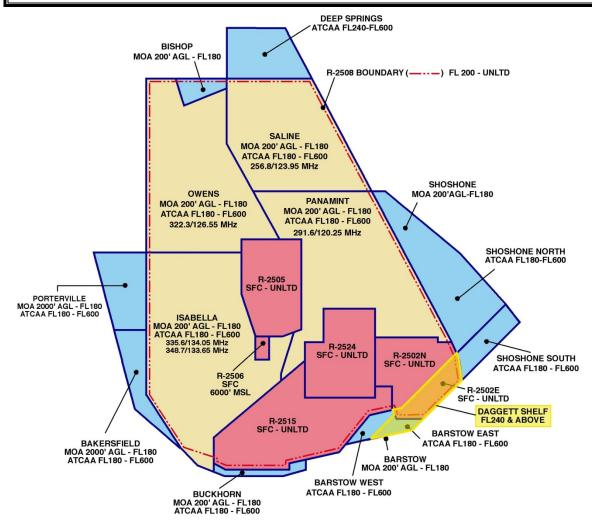
Airspace is either activated for military use or released for joint use.

When R-2508 Complex airspace is activated for military use, it is reserved as scheduled. When Complex airspace is not scheduled, it is released to the Federal Aviation Administration (FAA) for Joint-Use.

When scheduling airspace:

- Request only those areas and altitudes necessary for mission completion. Additional areas and altitudes may be requested in flight, if required, contingent upon the status of the airspace (activated for military use or released for joint use).
- CCF must have 2 hours notice to reactivate MOA airspace. Joshua Approach (FAA) will NOT issue a work area clearance when airspace is released for joint use.
- Schedule any weekend and holiday operations through CCF during normal CCF operating hours, <u>M-F 0600-1800 Local</u> (excluding Federal holidays) at 661-277-2508 DSN 527-2508.
- Outside normal working hours, changes to *previously scheduled* events shall be coordinated with the CCF duty airspace manager at: (866) 805-2851.
- Changes in Area that require activation of <u>additional</u> MOA airspace must be made at least 2 hours in advance to activate the airspace.

NOTE: TRACON is <u>NOT</u> authorized to schedule or activate any R-2508 Complex Airspace. Advanced scheduling is required through CCF.



B1390.04

Figure 4-3. Overview of R-2508 Complex Airspace.

4.2.2 Aircraft Scheduling

To schedule aircraft in the R-2508 Complex:

- 1. Submit the R-2508 Complex Airspace Request Form to CCF by 1700 (local) one working day prior to the date of intended use.
- 2. Submit the R-2508 Complex Airspace Request Form for weekend or holiday period events to CCF by 1700 (local), the Friday before.

If the Airspace Request Form is late, airspace/work areas may not be available due to the release of Complex airspace for joint use.

Information shall include:

- Aircraft Call Sign
- Number and Type aircraft
- Estimated time of entry (in ZULU) into Complex airspace
- Estimated delay within Complex airspace (1+00, 1+30 etc.)
- Altitudes (highest altitude required for mission)
- Departure/Arrival airport
- Requested and/or approved airspace. Indicate work areas (MOAs/ATCAAs) <u>and</u> any internal restricted areas.

<u>Aircrews are responsible for scheduling any Internal Restricted areas with the appropriate agency.</u>

Remarks

Type mission/activity to be conducted

Mission frequency, if required

Any MTRs, low-level or navigation routes that affect R-2508 Complex airspace. (Aircrews are responsible to schedule any route of intended use with the appropriate route scheduling agency)

Any special activities (e.g., NVG/NVD, ECM, Tanking, "Lights out," etc.)

Call Signs

Call signs provided to CCF for activities in the R-2508 Complex shall not exceed 7 characters/numbers and shall be the same as filed on a DD-175. Two-letter abbreviated call signs, such as BH-1 for "Bloodhound 01", will be interpreted and broadcast as "BRAVO HOTEL 01" by Air Traffic Control (ATC). Tactical call signs shall not exceed 7 characters/numbers and shall be a pronounceable word, in accordance with *DoD FLIP*, *General Planning (GP)*, *Flight Plans*.

Additions, Changes, and Cancellations

Add-ons, call sign changes, or time slips shall be coordinated with CCF. Any uncoordinated changes more than 30 minutes before or 60 minutes after are considered unscheduled events and may be denied entry.

- If changing previously scheduled events after CCFs normal working hours (0600-1800 M-F) contact CCF duty Airspace Manager at: (866) 805-2851.
- Changes that require activation of additional airspace must be made at least 2 hours prior to activate the airspace.

Notification of cancellations is required to ensure proper management and release of Complex airspace for joint use.

4.2.3 Policy for Unscheduled Aircraft

For unscheduled aircraft, the following procedures are enforced:

- 1. Fixed-wing units failing to comply with scheduling policies may be restricted from entry/operating within R-2508 Complex airspace.
- 2. IFR aircraft may encounter extensive delays or may be denied access when requesting to transit the R-2508 Complex if they are not a participating aircraft.

4.2.4 Transitioning Participating Aircraft

Participating aircraft that have filed a flight plan to land at Naval Air Weapons Station (NAWS), China Lake or Edwards Air Force Base must schedule with CCF. Failure to do so will cause the aircraft to be considered as unscheduled.

4.3 Complex Scheduling Agencies

Units planning operations in R-2508 Complex airspace should be prepared to coordinate and schedule through one or more of the following agencies that have scheduling and operational control.

Area	Agency	Hours of Operation	Function	Contact Numbers
R-2508, MOAs & ATCAAs	R-2508 Central Coordinating Facility (CCF)	0600–1800 M-F	Complex Management, User / Pilot	DSN 527-2508 (661) 277-2508
	• (Briefings, Airspace Scheduling	Fax: DSN 527-4798 (661) 277-4798 Mobile: 1-866-805-2851
			E-mail: 2508CCF	
R-2502N / R-2502E	NTC Fort Irwin	24 hours a day	Scheduling	DSN 470-4320 / 6816 (760) 380-4320 / 6816 Fax: DSN 470-6368 (760) 380-6368
		0800–1600 M-F	Installation Aviation Officer	DSN 470-5606/ 5852 (760) 380-5606 / 5852 Fax: DSN 470-6368 (760) 380-6368
R-2505 / R-2506	NAWCWD China Lake	0700–1700 M-TH 0700–1600 Non- civilian payday Fridays	COSO Range Scheduling	DSN 437-6800 (760) 939-6800 Fax: DSN 437-6950 (760) 939-6950
			Test Management Office	DSN 437-6807 (760) 939-6807 Fax: DSN 437-6950 (760) 939-6950
R-2515	Edwards AFB	0600–1700 M-F	Resource	DSN 527-3940 / 4110
R-2315	Edwards AFB	0000-1700 WI-r	Operations Center	(661) 277-3940 / 4110 Fax: DSN 527-9685 (661) 277-9685
R-2524*	NAWCWD China Lake	0630–1630 M-TH	Echo Range (ECR) Scheduling	DSN 437-9128 / 9131 (760) 939-9128 / 9131 Fax: DSN 437-9152 (760) 939-9152
			Test Management Office	DSN 437-9149 (760) 939-9149
Superior Valley	NAWCWD China Lake	0630–1630 M-TH	Range Manager	DSN 437-9434 (760) 939-9434 Fax: DSN 437-9152 (760) 939-9152

*R-2524 <u>does not</u> schedule Superior Valley Tactical Training Range.

4.4 Special Activities

This section discusses special activities that are carried out within the Complex that may affect where and how other missions are flown within the Complex and lead time required:

"Lights Out" Operations

Electronic Counter Measures

Flares

Refueling Areas

Supersonic Operations

Airborne Radar Unit (ARU)/Airborne Warning and Control Systems (AWACS)

Operations

Tow Operations

Large Scale Exercises

Unmanned Aerial System (UAS)

CCF has the authority to designate refueling areas, ACM areas, entry/exit routes, etc., and will coordinate the proposed operation to minimize impact on other Complex users while retaining scenario realism.

4.5 Scheduling Special Activities

Unless otherwise coordinated, requests for special activities must be submitted IAW paragraph 4.5. Lead time is required to allow all necessary coordination/changes to be approved prior to the scheduled operation.

- Lead times and approval requirements are required to allow other units to be briefed on the operation (times, routes, altitudes, activities, etc.) and de conflict the proposed operation from other activities within the Complex.
- Appendix C: Mission Planning Checklist, is designed to be provided to CCF in order to simplify coordination of Special Activities for missions involving 10 or fewer aircraft.

4.5.1 "Lights Out" Operations

"Lights out" operations are allowed within the following restricted areas: R-2505,R-2515, R-2524, R-2502N, and R-2502E. "Lights out" operations within R-2508 require units to establish a Letter of Procedure (LOP) with the Complex Control Board (CCB).

Units requesting "Lights out" operations within R-2508 shall schedule NLT 1700L day prior or IAW CCB LOP. For any other internal restricted areas contact the appropriate scheduling agency for the internal restricted area listed in Section 2.3.

- Aircrews shall advise the controlling agency when commencing and terminating "lights out" operations.
- Aircrews shall leave aircraft position lights ON while transiting to and from the scheduled restricted area. Turn lights OFF only when authorized within the internal restricted area.

*A waiver to 14 CFR Part 91.209 is unnecessary if the aircraft is operating in a restricted area in compliance with the using/scheduling agency's rules of operation for that internal restricted area.

4.5.2 Electronic Counter Measures/Chaff

For activities using electronic counter measures (ECM) (jamming and/or chaff) in the R-2508 Complex, you must pre-coordinate with and obtain approval from appropriate Base Spectrum Managers. Users must inform CCF about these activities by indicating in the remarks section of the airspace request form.

Spectrum Managers	DSN	Commercial
WAFC, Pt. Mugu	351-7983	(805) 989-7983
AFFTC, Edwards AFB	527-2390	(661) 277-2390
NAWCWD, China Lake	437-6827	(760) 939-6827
National Training Center, Fort Irwin	470-3043	(760) 380-3043

4.5.3 Flares

Flare use is limited to internal restricted areas only. Flare use must be coordinated with the appropriate restricted area's scheduling agency.

4.5.4 Refueling Areas

The R-2508 Complex has four *unpublished* refueling areas (see Figure 4-4. These areas are available for use and must be scheduled with the CCF or Edwards AFB Resource Operations Center NLT 1700L day prior to mission. **Refueling areas are within concurrent use airspace see and avoid procedures apply.**

Refueling area definitions:

Area	Entry	Outbound	Latitude	Longitude	Frequency
Isabella	PMD 345°/ 35	PMD 345R, left turns	35°13'N	118°04'30"W	234.825 MHz
Coaldale	OAL 155°/ 60	OAL 155R, left turns	37°00'N	117°33'W	252.175 MHz
	36°27'N 117°00'W		36°27'N	117°00'W	
D		Left turns	36°27'N	117°30'W	272.175
Panamint		between	36°17'N	117°30'W	MHz
			36°17'N	117°00'W	
Shoshone	BTY 150°/ 60	BTY 150R, left turns	35°50'N	116°26'W	272.175 MHz

Cautions and Warnings!

For pilots operating in the vicinity of R-2508 Complex Refueling areas:

- 1. Always use the "See-and-Avoid" principle throughout your refueling operations.
- 2. Tanker areas are <u>NOT exclusive-use airspace</u> and are <u>NOT protected</u> from other Complex aircraft operating in the area.
- 3. If you see a tanker formation that is not part of your operation, avoid the formation by at least 2,000 feet vertically and 5 miles horizontally. This distance is used to reduce the risk of incident due to emergency breakaways or maneuvers by the tanker formation.
- 4. Request the status of refueling areas from High Desert TRACON (Joshua).

No radar coverage is available below 10,000 feet mean sea level (MSL) for the <u>Shoshone</u> and <u>Coaldale</u> refueling areas.

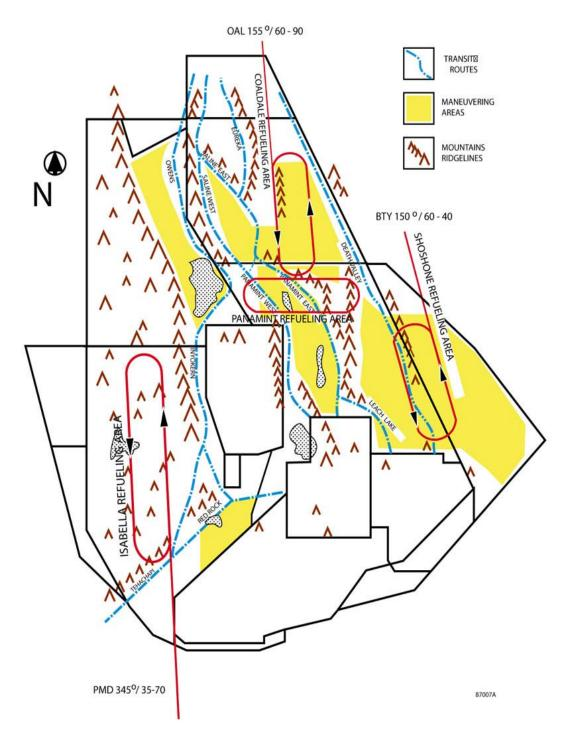


Figure 4-4. Refueling and Maneuvering Area's and Transit Routes in the R-2508 Complex.

4.5.5 Supersonic Operations

Supersonic flight is authorized in the High-Altitude and Black Mountain supersonic corridors (see Figure 4-5) when properly scheduled.

Supersonic flight is not normally authorized in R-2508, MOAs, or ATCAAs unless approved by the CCB in advance. Supersonic operations may be conducted in other internal restricted areas after receiving specific approval from the appropriate scheduling agency.

Supersonic operations outside R-2515 require prior coordination with the appropriate scheduling agencies (R-2524/2502), and if required, file DD-175.

High Altitude Supersonic Corridor Entry/Exit Point one (1), (East-West, West-East) runs shall remain with R-2515.

To schedule the supersonic corridors, contact the Edwards Resource Operations Center for same day operations at DSN: 527-3940, next day or future operations at DSN: 527-4110.

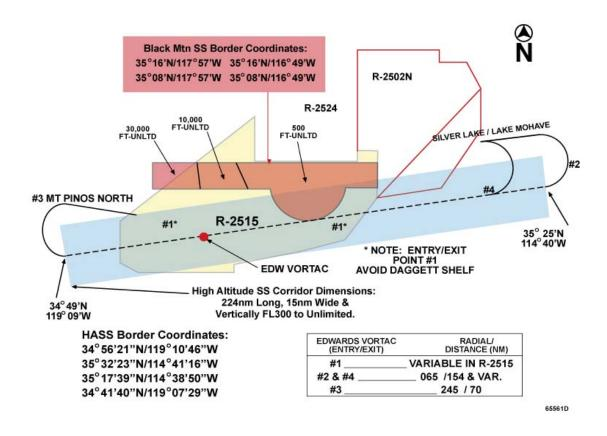


Figure 4-5. Supersonic Corridors

4.5.6 Tow Operations

Three categories of towed items are allowed within the R-2508 Complex:

- (a) Items towed within 500 feet of tow aircraft
- (b) Items towed between 500 feet and 1 statute mile from tow aircraft
- (c) Items towed more than 1 statute mile from tow aircraft

Regardless of the category, all tow operations will be scheduled with CCF NLT 1700 day prior (coordination not needed if within 100 feet behind the aircraft). In addition, the pilot will notify the ATC facility or MRU on initial contact of intent to conduct tow operations.

The following rules apply to tow operations:

- 1. Tow operations are only authorized in VMC conditions. Operations involving categories (a) and (b) require advance notice to the CCF IAW Special Activities scheduling procedures.

 Night tow operations are limited to category (a) only.
- 2. Category (b) tow operations are considered an additional hazard in the MOAs/ATCAAs and must use a chase aircraft. The chase aircraft must remain close enough to the towed item to provide a visual cue for non-participating aircraft that the towed object is between the chase and towing aircraft.
- 3. Category (c) tow operations (or category (b) operations where it is not feasible to use a chase aircraft) **must** be approved by a Complex Control Board-recognized Safety Review Board (SRB) or Executive Review Board (ERB) (i.e., AFFTC, NAWCWD, or NASA). Following the SRB/ERB assessment, the project must obtain CCB approval prior to flight. These operations <u>also</u> require coordination with CCF at least 5 days prior to the mission being flown.

<u>WARNING:</u> If the towed object is inadvertently released, the towing aircraft shall notify the ATC facility or MRU <u>immediately</u>. User should consider avoiding populated areas within the Complex while conducting tow operations.

4.5.7 Airborne Radar Unit (ARU) and Airborne Warning and Control Systems (AWACS) Operations

Air Force AWACS will coordinate procedures and contingency plans with participating military units to ensure compliance by mission aircraft. Navy ARUs will coordinate their procedures and contingency plans with the Carrier Air Wing Strike Leader. ARU/AWACS must Schedule with CCF NLT 1700L day prior.

Responsibilities for **both** ARUs and AWACS include:

- 1. Provide mission frequency to Joshua that enables direct contact between Joshua and mission aircraft.
- 2. Obtain orbit airspace to provide service to an exercise taking place within the R-2508 Complex. Aircrews shall:

- Coordinate with CCF for orbits within R-2508
- Receive a Work Area Clearance from Joshua for orbits inside the R-2508 Complex
- Coordinate with CCF and appropriate ARTCC for orbits outside the R-2508 Complex
- 3. Advise Joshua as soon as possible when an aircraft declares an emergency or encounters any unusual situation that requires any form of special handling. Follow these procedures:
 - Initiate a radar correlation check.
 - Maintain communications with Joshua on the appropriate ATC frequency or a precoordinated mission/tactical frequency (AWACS/ARU).
 - Do not provide air traffic control services to mission aircraft (e.g., IFR services, ATC clearances, etc.
 - Provide coordination for squawks and call signs for inbound/outbound mission aircraft
 (AWACS/ARU). However, do not change the Mode 3 discrete beacon code assignment
 for mission aircraft working inside the R-2508 Complex. Flight split-off aircraft not
 assigned a Mode 3 discrete beacon code by Joshua may be instructed to squawk a nondiscrete beacon code while in assigned mission airspace.
 - Provide mission aircraft mission support.
 - Provide Joshua with:
 - A 5-minute advance notice of mission completion
 - Call sign of the first element that has completed mission operations in the R-2508 Complex
 - Position of the last mission element that will exit the R-2508 Complex
 - When mission(s) is/are completed, advise mission aircrew(s) to remain within assigned airspace and contact Joshua on the ATC frequency.

NOTE: All aircraft are operating within concurrent use airspace see and avoid procedures apply.

Responsibilities for Joshua are to:

- 1. Perform all coordination with the appropriate ARTCC for inbound/outbound mission aircraft.
- 2. Issue a Work Area Clearance and assign a Mode 3 discrete beacon code to mission aircraft.
- 3. Forward mission aircraft radar data information to the AWACS/ARU to include:
 - Aircraft identification
 - Assigned discrete beacon code
- 4. Inactively monitor the AWACS/ARU mission/tactical frequency.
- 5. Provide traffic advisories, traffic alerts on non-mission aircraft operating in the R-2508 Complex, and boundary advisories on the mission/tactical frequency.
- 6. Issue departure clearances and perform all associated ATC coordination with the appropriate ARTCC.

NOTE: Joshua will not provide advisories between mission aircraft.

4.6 Large-Scale Exercises

Large-scale exercises are those involving multiple-day/multiple-range activities, more than 10 participating aircraft utilizing the airspace simultaneously, and/or are very complex. All large-scale exercises using the R-2508 Complex must coordinate with CCF at least 15 days in advance of intended operations.

Depending on the complexity, duration, and size of the exercise area, exercise planners should expect to meet one or more of the following conditions, as determined by the CCF:

- 1. Provide scenario of exercise plan and airspace requirements to CCF and TRACON by e-mail, or fax.
- 2. Coordinate in advance with FAA (ARTCCs, TRACON), Military Representatives to FAA, CCF, and/or other special-use airspace agencies.
- 3. Set up a mission briefing for all participating aircrews.
- 4. Generate an operations plan covering detailed operating procedures to which the range agency and CCF will have direct input.
- 5. Serve as special frequency management liaison.

NOTE: Mission planners are *strongly encouraged* to take advantage of CCFs extensive knowledge and experience in coordinating complex, large-scale exercises. CCF can provide users with coordination requirements, FAA ATC and flight planning requirements and recommendations to achieve overall mission success. Early contact with CCF can prevent major changes to exercise plans.

Most large-scale exercises require the use of airspace/land ranges managed by various members of the Joint Policy and Planning Board (JPPB). Planners must formulate the desired exercise plan along with alternative options as early as possible in order to coordinate mission requirements and negotiate exercise approval.

Most airspace coordination may be handled through the agencies listed in Section 4.3. The following list of organizations that <u>may</u> require separate or additional coordination:

Agency	DSN	Commercial
Air Force Representative to FAA Western-Service Area	382-5204	(425) 227-2947
Navy Representative to FAA Western- Service Area	N/A	(425) 227-2740
Army Representative to FAA Western- Service Area	375-6129	(425) 227-2953
Los Angeles ARTCC Military Liaison	640-1290	(661) 265-8287
Oakland ARTCC Military Liaison	730-1595	(510) 745-3334
High Desert TRACON	527-2023	(661) 277-2023

4.7 Unmanned Aerial System (UAS)

To receive approval for new/immature Unmanned Aerial System/s (UASs), operations in the R-2508 Complex, submit a detailed proposal to the CCB via the CCF and the appropriate Safety Review Board (SRB) or Executive Review Board (ERB) listed in subsection 4.7.2.

The guidelines are discussed as follows:

- 4.7.1 Proposal Submission Timelines
- 4.7.2 Safety Review
- 4.7.3 Scheduling and Coordination
- 4.7.4 Post Mission Evaluation

4.7.1 Proposal Submission Timelines

Minimum timelines:

System Maturity	Minimum Coordination Required	Approval Authority
New SystemImmature	At least 90 Days	CCBSRB or ERB required
 Semi Mature Previously coordinated program Inactive for over 6 months 	At least 5 days	Coordination with CCF
Mature System	At least 2 days	 CCF will evaluate May require schedule changes to minimize impact on other missions (see scheduling process below).
Profile changes	NLT 1700 Day Prior	 Time to brief affected agencies. Changes not received in this time may affect airspace availability.

^{*}LOA coordination takes at least 90 days from the original written request. The LOA depends on CCB agreement with the proposed operating procedures and the results of the Safety Review (discussed below). The LOA is usually worked concurrently with other coordination.

4.7.2 Safety Review

The CCB will review proposals to ensure safety concerns are addressed. CCB shall refer all new programs to the appropriate authority (SRB/ERB) for a safety review. The reviewing organization will, at a minimum, consider the procedures identified in this handbook in conjunction with their safety review.

4.7.3 Scheduling and Coordination

Once you receive CCB approval for your UAS operations, and a Letter of Agreement (if required) and all procedures have been finalized between the project, High Desert TRACON, and the CCB, you must still coordinate and schedule individual operations in the appropriate airspace with the CCF and/or appropriate internal range scheduling activity.

4.7.4 Post Mission Evaluation

Projects are encouraged to perform a post mission evaluation that discusses the benefits and/or constraints, of the R-2508 UAS safety review process, and report them to the CCB.

4.8 Flight Planning

Refer to *DoD FLIP* for flight plan filing requirements. All aircrews filing to land or planning to operate in the Complex must understand and operate in accordance with the R-2508 Complex concept explained in Section 5.1.1 of this Handbook.

- All scheduled operations originating outside the R-2508 Complex shall file in accordance with the following procedures unless the flight will terminate at an installation within the R-2508 Complex.
- These procedures shall be followed to ensure availability of an IFR clearance when flights are ready to RTB. Failure to comply may result in a delay in the Complex while Joshua Approach attempts to obtain an IFR clearance.

To file IFR to/from R-2508 Complex:

1. File <u>Two</u> IFR flight plans or legs, one to enter and one to depart the R-2508 Complex. To ensure proper flight plan processing for Joshua Approach, flights not intending to land at an airport within the R-2508 Complex should file "<u>R-2508</u>" as the destination and point of departure for the return flight plan/leg.

				DATE 01/01/0		N AIR	CRAFT DES F-22/	SIGNATION R
TYPE FLT PLAN	TRUE AIRSPEED	POINT OF DEPARTURE	PROPOSED DEPARTURE TIME (Z)	ALTITUDE	ROUTE OF FLIGHT		то	ETE
I	450	NFL	1900	290	OAL EWALD		R-2508	0+15
I	450	R-2508	2000	290	EWALDOAL		NFL	0+15

Figure 4-6. Sample DD Form 175, Military Flight Plan.

- 2. Aircraft landing or departing from an airport within the R-2508 Complex should file that airport as the destination and/or departure point of the flight plan.
- 3. The point of entry/exit into R-2508 airspace should be an R-2508 Entry/Exit fix (see Figure 4-7) as listed in this section. This does not preclude ATC from clearing aircraft to enter/exit other R-2508 Complex boundary locations.

NOTE: Filing a flight plan does not relieve the aircrew of the responsibility for scheduling the appropriate airspace with CCF.

For VFR flights:

- 1. Obtain a Work Area Clearance from Joshua Approach/SPORT before conducting operations in the R-2508 Complex.
- 2. All Complex aircraft shall advise Joshua Approach/SPORT before departing R-2508 Complex airspace.

R-2508 Complex Entry and Exit Points

Name	Radial / DME	Latitude	Longitude
FAANG	NLC 043°/77	37°00'00"N	118°35'03"W
EWALD	BTY 274°/71	37°12'00"N	118°07'48"W
HAMBO	BTY 283°/50	37°12'00"N	117°38'33"W
HARNE	BTY 274°/22	36°55'25"N	117°11'15"W
JENID	BTY 175°/27	36°21'15"N	116°51'30"W
HEINY	BTY 154°/58	35°51'30"N	116°32'33"W
DAGGS	EDW 076°/38	34°59'00"N	116°57'00"W
ROSIE	PMD 317°/15	34°51'08"N	118°12'23"W
CHADS	*NID 226°/51	35°15'00"N	118°35'00"W
ROMOF	*NID 267°/44	35°49'00"N	118°35'03"W
SWOOP	NLC 075°/67	36°19'00"N	118°35'05"W
KIOTE	NLC 062°/68	36°34'20"N	118°35'24"W
MITEL	CZQ 086°/61	36°41'03"N	118°35'03"W

*NID TACAN is unmonitored when China Lake airfield is closed.

FAA published Entry/Exit points.

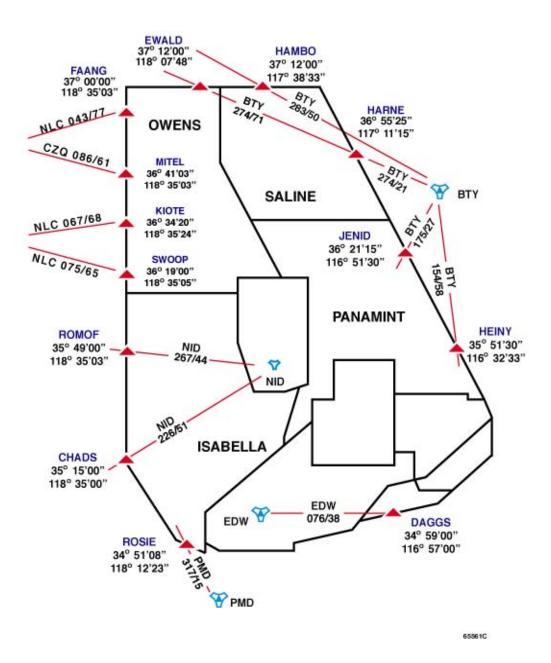


Figure 4-7. R-2508 Complex Entry/Exit Points.

5.0 R-2508 Flying Procedures

This section discusses the following:

- 5.1 Flying Procedures
- 5.2 Special Considerations

5.1 Flying Procedures

All Complex users must understand and comply with the R-2508 Complex procedures.

1. Participating Aircraft: "Participating aircraft" are aircraft under the command of, or sponsored by, the Navy, Air Force, or Army members of the R-2508 Joint Policy and Planning Board (JPPB), and civilian aircraft under Letter of Agreement with the R-2508 Complex Control Board (CCB), whose flights require operations above FL180.

NOTE: Civilian flights in the R-2508 Complex that will remain below FL180 (18,000 MSL) for the entire mission are not considered participating aircraft.

2. Non-Participating Aircraft. "Non-participating aircraft" are defined as aircraft that cannot comply with the terms of the R-2508 Complex procedures. These aircraft <u>shall be provided IFR services</u>, as specified in FAA Order 7110.65, <u>on a non-interference basis</u>, and can expect to encounter delays.

5.1.1 Specific Procedures

These procedures apply to participating aircraft operating within R-2508 Complex.

All aircraft within R-2508, MOAs, or ATCAAs shall operate VFR.

- If unable to maintain VFR, aircraft shall notify the controlling agency and request an IFR clearance.
- The purpose of an IFR clearance is to position the aircraft in weather conditions that permit VFR flight, to exit the area, or to return to base if unable to locate VFR conditions.
- After re-encountering VFR weather, the aircrew shall be responsible for canceling IFR clearance.

"See-and-Avoid" concept. Scheduling or receiving a clearance to operate within the R-2508 Complex does not constitute exclusive use of the area.

Those operations requiring exclusive use will normally be conducted within internal restricted areas. On rare occasions, exclusive use of R-2508 Complex airspace may be granted by the CCB within well-defined boundaries.

All participating aircraft operating in the R-2508 Complex are required to have an operational transponder and Mode C, unless otherwise pre-coordinated.

- All aircraft shall remain on the ATC-assigned transponder code while operating in the R-2508 Complex unless otherwise directed by ATC.
- The flight lead for standard formation flights shall squawk normal and wingman shall squawk standby.
- Upon breakaway into elements or individual flights, the element lead or individual aircrew shall set the transponder in accordance with the following:

- Advise Controlling Agency of breakaway elements' call sign(s), number and type of aircraft, and request beacon code assignment.
- Advise Controlling Agency if traffic calls are required between elements.

Aircrew(s) shall accept traffic advisories from Joshua Approach, China Control, or SPORT unless otherwise coordinated. Controllers shall issue traffic advisories, safety alerts, and boundary calls.

- Aircraft operating in support of **R-2505**, **R-2506** or **R-2524** operations will normally be provided radar advisory services by **China Control**.
- Aircraft operating in support of **R-2515** operations will normally be provided radar advisory service by **SPORT**.
- Aircraft operating in support of **R-2502** operations will normally be provided traffic advisory service by **Sundance**.

Flights shall maintain two-way radio communications with the Controlling Facility on the appropriate frequency unless otherwise coordinated. Carry out intra-flight communications on a secondary frequency.

5.1.2 Operating Procedures

These operating procedures apply to all aircraft within R-2508 Complex.

- 1. All aircraft shall obtain a Complex Clearance, prior to operating.
 - All flights shall contact Joshua Approach on a Work Area Frequency (see below) prior to Complex entry and exit. Initial contact shall include a request for a Complex Clearance and altitudes.

Work Area	Frequencies
ISABELLA	335.6 / 134.05
(ATC Primary)	348.7 / 133.65
OWENS	322.3 / 126.55
SALINE	256.8 / 123.95
PANAMINT	291.6 / 120.25

• Joshua will issue appropriate Complex Clearance to allow flights to operate VFR in the R-2508 Complex and will normally be given in an abbreviated format as follows:

<u>SAGE 2:</u> Specifies a clearance to operate within the Isabella (excluding the Inyokern Transition Area during active times, 0500-0700, 1100-1300, and 1800-2400 daily, Local time), Owens, Saline, and Panamint Work Areas at and below FL290. Aircraft shall schedule higher altitudes when required and request real time with Joshua Approach.

NOTE: It is the sole responsibility of the pilot in command to know the Inyokern Transition Area active times and abide by the above clearance.

NOTE: All participating units operating within the Complex over the Sequoia and Kings Canyon National Parks (SEKI) in the western Owens work area maintain an altitude of flight level (FL) 180 or above unless that area is specifically scheduled in accordance with established procedures through the Central Coordinating Facility (CCF). All participating unit activities requesting the airspace below FL180 over SEKI in the western Owens work area shall schedule that work area in advance with the CCF in accordance with current procedures. Unscheduled operations below FL180 over SEKI are authorized at anytime for safety of flight considerations. At no time will any participating aircraft descend below 3,000 ft AGL within the boundaries of SEKI except in an emergency situation.

PANCHO 2: Specifies a clearance to operate within the Isabella (excluding the Inyokern Transition Area during active times, 0500-0700, 1100-1300, and 1800-2400 daily, local time), and the Panamint Work Area at and below FL500, the Owens and Saline Work Areas at and below FL290. **Edwards aircraft only:** Barstow MOA, Barstow East at and below FL230, and Barstow West at and below FL500. Aircraft shall schedule higher altitudes when required and request real time with Joshua Approach.

NOTE: Only *locally based* aircraft (Edwards AFB, China Lake, and Palmdale [Plant 42]) are authorized to use a PANCHO 2 Clearance.

WAR 2: Specifies a clearance to operate in the Saline and Panamint Work Areas at and below FL290, Shoshone MOA, and the Shoshone North and South ATCAAs at and below FL230. If requested, and scheduled for higher altitudes in the Shoshone North and South ATCAAs, pilots may expect clearance to those altitudes on a real-time basis.

NOTE: <u>ONLY</u> aircraft scheduled through Green Flag and operating in support of NTC FT. Irwin rotational exercises are authorized a WAR 2 Clearance. It is the responsibility of the pilot in command to schedule to operate within R-2502N/E.

It is the responsibility of the pilot in command to ensure the unit is properly scheduled and knows the appropriate procedures for entry into R-2502N/E, R-2505, R-2515, and R-2524.

 Aircrews are responsible for remaining within the vertical and lateral confines defined by the clearance. If the aircraft leaves the vertical or lateral confines of the clearance, a flight violation may be filed.

NOTE: Aircrew(s) issued clearance altitudes lower than mission requirements must request higher altitudes from Joshua Approach.

- 2. Aircraft shall remain on the assigned local altimeter while operating in the R-2508 Complex, regardless of altitude. The facility altimeter to use in specific areas is included with the information about each area (see Chapters 6, 7, and 8).
- 3. Participating aircraft departing the R-2508 Complex shall maintain VFR until crossing the R-2508 Complex boundary.
- 4. Flight crews are responsible for obtaining an en-route clearance prior to departing Complex boundaries IFR. If departing VFR, advise Joshua Approach.
- 5. Joshua Approach is not responsible for providing IFR separation between participating IFR and VFR traffic operating in the R-2508 Complex. Joshua Approach shall provide IFR separation between all IFR participants and those non-participating aircraft operating on an IFR clearance.
- 6. Active and inactive monitoring of mission frequencies depends on availability of radio resources at Joshua Approach.
 - Active Monitoring. Joshua Approach tunes the transceiver to the mission frequency requested, <u>listens on the frequency</u>, and <u>makes traffic/boundary calls on mission</u> <u>frequency</u>.
 - *Inactive Monitoring*. Joshua Approach tunes transceiver to mission frequency requested, but does NOT listen on frequency. Traffic and boundary calls will be made on mission frequency as needed. Direct pilot-to-controller communications requires the pilot to switch to an ATC frequency.
 - When using Maneuvering Areas (see Figure 4-4) for ACM or any other mission requiring extensive maneuvering, advise Joshua Approach of the area.
 - When conducting ACM, aircrews should be aware of noise-sensitive areas that must be avoided to the maximum extent possible.
- 7. When transiting to work areas or RTB, make every effort to use ridgeline transit routes (see Figure 4-4) and/or fly below 5,000 feet AGL to de-conflict with possible maneuvering activities.
- 8. Beware that low-level flying activities are conducted at altitudes below the radar horizon and in areas with marginal communications coverage. This reduces the ability of Joshua Approach to provide traffic advisories.

5.1.3 Low-Level Flying

Aircraft operating below 1,500 feet AGL (including MTR's) within or transitioning the R-2508 Complex work area airspace shall monitor and provide position reports on frequency 315.9 MHz. This frequency assists aircrews in avoiding conflicts with other aircraft operating low-level below radar coverage. Pilots are required to check in on the appropriate ATC frequency with Joshua Approach and request change to the low-level frequency. This frequency is used in the same manner as a UNICOM with pilots broadcasting their position and intentions as they progress through the area. Aircrews shall check in and out on an ATC frequency with Joshua Approach and request to change to the low-level frequency. Dual radio aircraft shall continue to monitor appropriate ATC or mission frequency.

NOTE: Frequency 315.9 IS NOT monitored by Joshua Approach

The following GEO reference points apply to aircraft operating low level in the R-2508 Complex and to communicate aircraft position on 315.9.

OWENS VALLEY	N LAT	W LONG
TINEMAHA RESV. "TDAM"	N 37 03 41.50 / N 37 03.692	W 118 13 10.80 / W 118 13.180
INDEPENDENCE	N 36 48 54.79 / N 36 48.913	W 118 12 15.41 / W 118 12.257
LONE PINE	N 36 35 25.35 / N 36 35.423	W 118 02 47.25 / W 118 02.788
OWENS LAKE BED	N 36 21 32.90 / N 36 21.548	W 117 57 46.90 / W 117 57.782
SALINE VALLEY		
EUREKA DUNES	N 37 05 58.00 / N 37 05.967	W 117 40 22.00 / W 117 40.367
NUDY CAMP	N 36 48 17.80 / N 36 48.297	W 117 46 25.20 / W 117 46.420
SADDLE	N 36 32 02.40 / N 36 32.040	W 117 33 41.60 / W 117 33.693
DEATH VALLEY		
NORTH DEATH	N 36 58 00.00 / N 36 58.000	W 117 21 00.00 / W 117 21.000
STOVE PIPE	N 36 36 23.00 / N 36 36.383	W 117 08 47.00 / W 117 08.783
PANAMINT VALLEY		
STARWARS CANYON	N 36 21 48.80 / N 36 21.813	W 117 30 32.30 / W 117 30.538
DOGBONE	N 36 23 13.80 / N 36	W 117 24 18.10 / W 117

	23.230	24.302
BALLARAT MINES	N 35 56 43.30 / N 35 56.722	W 117 12 02.05 / W 117 12.034
TRONA AIRFIELD	N 35 48 44.20 / N 35 48.737	W 117 19 37.70 / W 117 19.628
ISABELLA		
LAKE ISABELLA	N 35 39 00.00 / N 35 39.000	W 118 23 00.00 / W 118 23.000
NEEDLES	N 36 07 00.00 / N 36 07.000	W 118 29 00.00 / W 118 29.000
INYOKERN AIRFIELD	N 35 38 00.00 / N 35 38.000	W 117 50 00.00 / W 117 50.000
MOJAVE	N 35 03 00.00 N / 35 03.000	W 118 08 00.00 / W 118 08.000
R2505		
COSO SAM	N 36 12 24.37 / N 36 12.410	W 117 21 00.00 / W 117 43.260
AIRPORT LAKE	N 35 54 06.66 / N 36 54.110	W 117 42 57.01 / W 117 42.950
R2515		
CUDDYBACK	N 35 17 00.00 / N 35 17.000	W 117 28 00.00 / W 117 28.000
HARPER LAKE	N 35 01 00.00 / N 35 01.000	W 117 16 00.00 / W 117 16.000
R2524		
CHARLIE AIRFIELD	N 35 35 00.00 / N 35 35.000	W 117 02 52.83 / W 117 02.880
SUPERIOR VALLEY	N 35 17 21.08 / N 35 17.350	W 117 06 15.10 / W 117 06.250
R2524 FORT IRWIN GEO REFS	N 05 40 45 05 / N 05	W 440 FO 40 00 /W 440
GATE	N 35 48 45.65 / N 35 48.750	W 116 53 18.39 / W 116 53.300
DEATH	N 35 57 00.00 / N 35 57:000	W 116 45 00.00 / W 116 45.000
MILLER	N 36 02 03.00 / N 36 02.500	W 116 26 02.00 / W 116 26.600
BANGOR	N 35 39 00.00 / N 35 39.000	W 116 16 36.16 / W 116 16.600
VENTURA	N 35 16 00.00 / N 35 16.000	W 117 01 00.00 / W 117 01.000
RACE TRACK	N 35 16 17.80 / N 35 16.297	W 117 57 30.90 / W 117 57.515

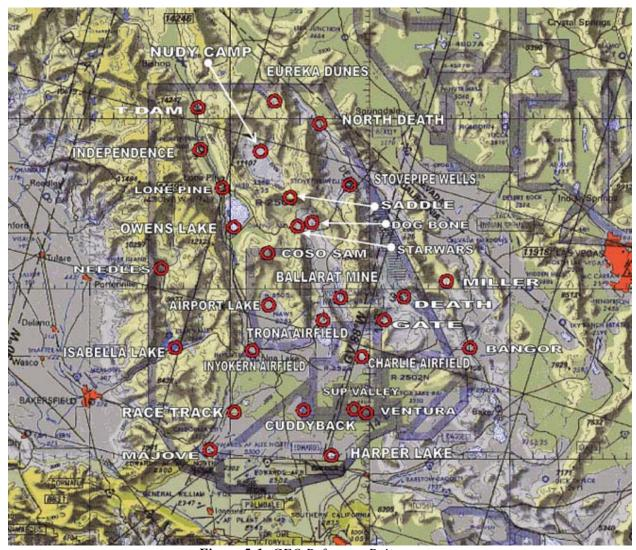


Figure 5-1- GEO Reference Points



Figure 5-2- GEO Reference points

5.2 Special Considerations

Special considerations include:

- Severe Weather Areas
- Open Skies Treaty Flights
- Reporting Suggestions for General Complex Changes (R-2508 Situation Report).

5.2.1 Severe Weather Areas

The Severe Weather Areas were developed to provide a method by which the FAA could request portions of the R-2508 Complex during periods of inclement weather. By letter of agreement, the FAA can request portions of R-2502N/E, R-2515, R-2524, Isabella, Barstow, and Panamint Work Areas.

- The Severe Weather Areas are requested and released by specific altitude blocks and times (i.e. Area 4 at or above FL290). If required, CCF can reactivate any released airspace in 20 minutes.
- Severe Weather Areas will only be released to the FAA with the consent of the using agencies after close examination of mission requirements of scheduled users.

Users should carefully consider mission requirements when responding to requests to release portions of their scheduled airspace. Aircrews shall be familiar with the dimensions of the Severe Weather Areas.

Area Definitions are as follows:

Area (1)	That portion of R-2515 that lies East of the boundary formed by following the NID 152° radial from 35°21'25"N/117°35'31"W direct to 34°51'14"N/117°26'36"W, then continuing east to encompass the Barstow MOA, Barstow East and Barstow West ATCAAs. This includes the overlapping portion of R-2515 and the Barstow MOA/ ATCAAs that are part of Area 5.
Area (2)	That portion of R-2515 that lies West of the boundary formed by following the NID 152° radial from 35°21'25"N/117°35'31"W direct to 34°51'14"N/117°26'36"W. This includes the overlapping portion of R-2515 that is part of Area 5.
Area (3)	That portion of the Isabella MOA/ATCAA that lies southwest of the PMD 330° radial, from 36°06'31"N/118°35'04"W south along the western most boundary of R-2508 to 34°48'40"N/118°07'34"W direct to point of beginning.
Area (4)	That portion of the Panamint MOA/ATCAA that lies southeast of the BTY 182° radial, from 36°26′04"N/116°53′05"W southeast along the eastern most boundary of R-2508 to 35°34′30"N/116°23′33"W. Thence along the northern boundary of R-2502N to 35°37′45"N/116°55′23"W, then north along the boundary of R-2524 to 35°47′45"N/116°55′23"W direct to 35°47′47"N/117°02′12"W direct to point of beginning.
Area (5)	That portion of R-2515 that lies south of the FIM 049° radial, from 34°48′00″N/117°47′28″W direct to 35°11′03″N/116°49′03″W, then continuing south to encompass the Barstow MOA, and the Barstow East and Barstow West ATCAAs.

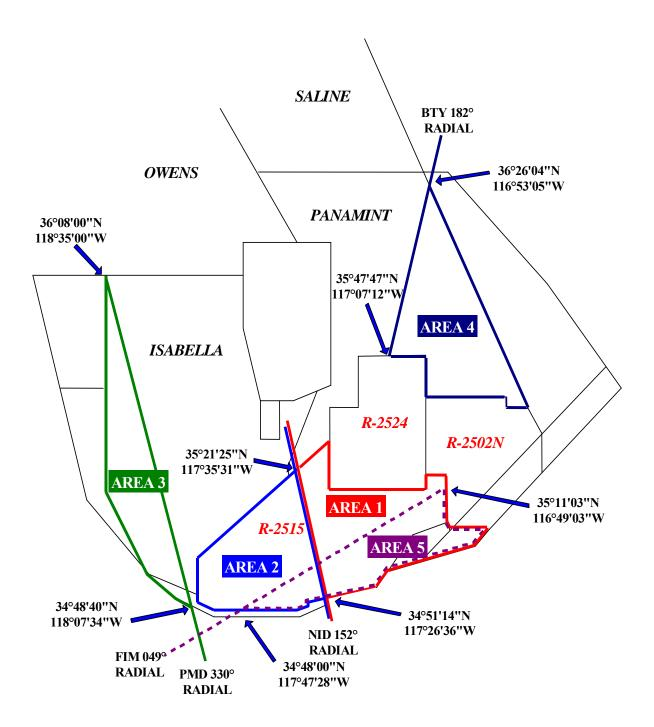


Figure 5-3. Severe Weather Areas

5.2.2 Open Skies Treaty Flights

Treaty provisions state that Open Skies flights take precedence over regular air traffic and allow flights through all Special Use Airspace.

CCF is the single point of contact to Joshua Approach, users, and Controlling Agencies for notification of proposed Open Skies flights in the R-2508 Complex. Upon notification, CCF will advise users/agencies of the intended flight path through Complex airspace.

- All users and agencies should be prepared to review and, if necessary, modify their flight requirements for R-2508 Complex airspace based on the proposed overflight window.
- Notice of the actual times and airspace affected by the Open Skies flight plan will be identified by CCF, as those details become available.

5.2.3 Reporting Suggestions for General Complex Changes (R-2508 Situation Report)

The R-2508 Situation Report (SITREP), **Appendix D**, provides R-2508 Complex users, controllers, and other interested parties with an informal method to identify and report circumstances or services that enhance or degrade their mission within the R-2508 Complex.

The SITREP provides R-2508 Complex management with informal user feedback and points out the positive aspects or needed changes to operating policies and procedures. Support by R-2508 Complex users is vital for this program to be effective.

*Timely submission of SITREPs is critical to improving policies, procedures, and ensuring continued safe operations within the R-2508 Complex.

NOTE: The information contained in the SITREP is for <u>Military Use ONLY</u> and for the exclusive purpose of improving air operations within the R-2508 Complex. The information (call signs and crew names) contained within the SITREP SHALL NOT be released.

This form does not replace formal reporting procedures such as the Hazardous Air Traffic Report (HATR), Operational Hazard Report (OHR), Hazard Reports (HAZREPS) or Near Mid-Air Collision Report (NMAC), nor does it address situations that will be reported and handled as flight or controller violations.

To submit a SITREP:

Submit the information via the R-2508 SITREP form located at: http://www.edwards.af.mil/r-2508.asp

E-mail, fax, or mail all pages to CCF (sees page 1-1 for address information). Upon receipt, CCF will:

- 1. Notify the submitter upon receipt.
- 2. Process the report for situation analysis and recommendations.
- 3. Submit the report and findings to the CCB.

The CCB will assign appropriate action for each situation.

6.0 Operating Procedures for R-2508 Major Work Areas

This chapter discusses the operating procedures for the following:

- 6.1 Isabella MOA/ATCAA
- 6.2 Owens MOA/ATCAA
- 6.3 Saline MOA/ATCAA
- 6.4 Panamint MOA/ATCAA

This chapter covers the following for each specific work area:

- Description and Operations
- Special Considerations
- Dimensions

The scheduling agency for these MOAs/ATCAAs is the CCF:

Hours of Operation		Contact Numbers
0600–1800 M-F	Phone:	DSN 527-2508 (661) 277-2508
	Fax:	DSN 527-4798 (661) 277-4798
	E-mail:	2508CCF@edwards.af.mil

Published hours of activation are: Monday - Friday 0600–2200L, All other times by NOTAM.

Published hours of operation for R-2508 is continuous

6.1 Isabella MOA/ATCAA

6.1.1 Description and Operations

The Isabella MOA covers 200 feet AGL to FL180 and the ATCAA covers FL180 to FL600 (see Figures 4-1 and 4-2). Isabella is typically used for the following activities:

- Primary holding point for armed aircraft using R-2505 and test aircraft using R-2524 Research, Development, Test, and Evaluation (RDT&E) and Operational Test and Evaluation (OT&E)
- Rapid maneuvering and ACM conducted over Saltdale/Koehn Lake (heavy use by Edwards AFB at all altitudes)
- Arrivals and departures from NAWS China Lake (R-2505)
- Orbit of refueling aircraft in support of restricted area operations
- Crossing of several Military Training Routes (MTRs) (see Figure 6-2)

6.1.2 Inyokern Transition Area

The Inyokern Transition Area (ITA) (Figure 6-1) is an area in the Isabella MOA developed to segregate FAR Part 121 (Air Carrier) aircraft from Complex users.

All participating aircraft are excluded from the ITA between (all times Local) 0500-0700, 1100-1300, and 1800-2400 daily, unless specifically approved by ATC.

During published operating hours, you may request the use of the ITA in two ways:

- 1. **Request transit of the ITA**. This is a request to cross the area on a one-time basis.
- 2. **Request to operate within the ITA**. This is a request to allow an aircraft to operate within the area for a given amount of time. The clearance to operate within the ITA will normally be given with a void time (time that the aircraft must be clear of the transition area).

NOTE: All clearances (i.e., Isabella, Sage 2, and Pancho 2) specifically exclude the ITA between (all times Local) 0500-0700, 1100-1300, and 1800-2400, daily.

The Part 121 aircraft makes six flights to and from Inyokern each day (three arrivals and three departures). Each flight takes approximately 15 to 20 minutes to transit the ITA.

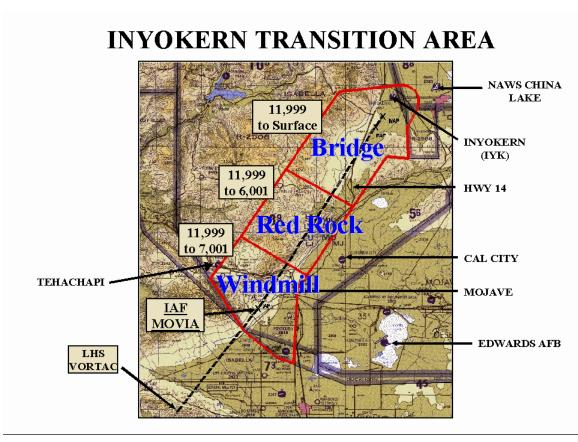


Figure 6-1. Inyokern Transition Area.

6.1.3 Special Considerations

Aircraft use the Edwards AFB local altimeter.

Altitudes in the MOA exclude the airspace up to and including 3,000 feet AGL floor over Domeland Wilderness Area, as it existed in 1977. The airspace also excludes the airspace up to and including 1,500 feet AGL within a 3 NM radius of the following airports:

- Rosamond
- Lloyds
- California City
- Tehachapi

- Inyokern-Kern County
- Kelso Valley Ranch
- Flying S Ranch
- Kern Valley

- Sacatar-Meadows
- Mountain Valley
- Kern County

^{*}The MOA excludes the airspace up to and including 4,800 feet MSL within a 4.3 NM radius of the Mojave Airport, excluding that airspace east and parallel to a line ½ mile west of R-2515.

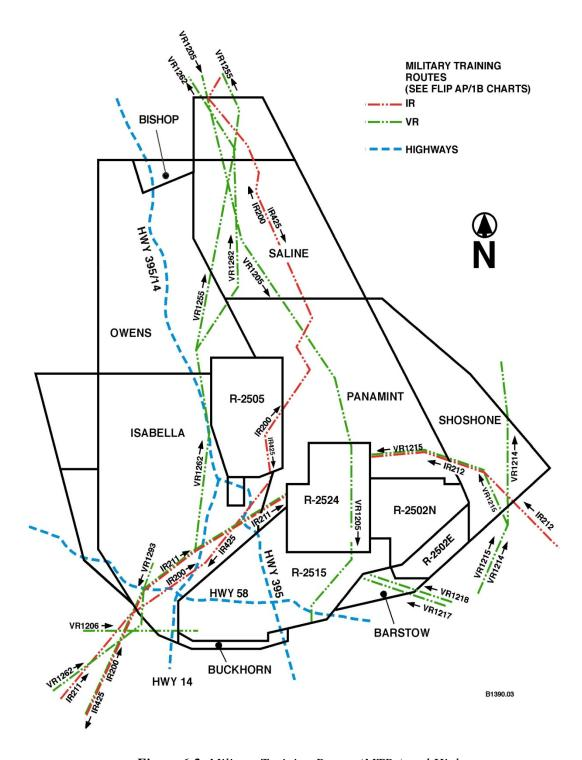


Figure 6-2. Military Training Routes (MTRs) and Highways.

Also, see Chapter 2, *R-2508 Complex Description and Use*, for more details concerning the following activities:

- Sailplane
- Ultralight
- General aviation VFR Transit routes (see Figure 2-4)
- Parachute
- Land Management helicopters and fixed-wing aircraft
- Populated areas: Inyokern, Lake Isabella, Kernville, Johannesburg, Randsburg, California City, Mojave, Sacatar (see Figure 2-7)
- Mojave Airport Class "D" Airspace
- Randsburg Mine (blasting)
- Trona Controlled Firing Area (CFA/Trona Corridor)
- Severe Weather Area (3) (see subsection 5.2.1)

6.1.4 Dimensions

The dimensions of the **Isabella MOA** are:

Beginning at 36°08'00"N/118°35'03"W; 36°08'00"N/117°53'03"W; thence direct thence south and east along the boundary of R-2505 to 35°39'15"N/117°29'26"W; thence direct 35°21'00"N/117°38'33"W; thence direct 35°19'20"N/117°38'33"W; thence along the western boundary of R-2515 to 34°49'40"N/118°05'48"W; thence direct 34°48'00"N/118°05'48"W; thence direct 34°51'00"N/118°14'03"W; thence direct 34°56'00"N/118°21'03"W; 35°15'00"N/118°35'03"W; thence direct

Thence direct to the point of beginning.

Dimensions for the Inyokern Transition Area and its subdivisions are:

Inyokern Transition Area: The starting point is the established Inyokern Shelf. Point A is the eastern most point at which an aircraft could be to complete the approaches.

Beginning at point B	35°41'30"N/117°48'50"W	Ref. IYK Shelf		
thence a 3 NM arc from point A	35°38'30"N/117°48'30"W	Ref. IYK Shelf		
to point C	35°37'30"N/117°45'00"W	Ref. IYK Shelf		
thence direct point D	35°33'45"N/117°47'20"W	Ref. IYK Shelf		
thence direct point E	35°28'00"N/117°47'03"W	Ref. FAAO 7400.8		
thence direct point F	35°28'15"N/117°51'30"W			
thence direct point G	35°19'00"N/117°58'30"W			
thence direct point H	35°06'20"N/118°08'03"W			
thence direct point I	35°03'50"N/118°10'00"W			
thence direct point J	34°50'00"N/118°10'50"W			
thence direct point K	34°51'00"N/118°14'03"W	Joint Use Letter of		
thence direct point L	34°56'00"N/118°21'03"W	Procedure		
thence direct point M	35°05'40"N/118°28'00"W			
thence direct point N	35°13'25"N/118°21'45"W			
thence direct point O	35°25'55"N/118°12'25"W			
thence direct point P	35°40'20"N/118°01'20"W			
Thence direct to point R (the point of beginning)				

Thence direct to point B (the point of beginning).

The following areas divide the ITA by altitude and protect descent on the approaches:

Windmill Area: The airspace from the Southwest boundary of the transition to a point 4 NM southwest of the 25-NM fix from ATLIS. The protected airspace is from 11,999 MSL to 7,001 MSL. Complex aircraft can be at and below 7,000 MSL or at and above 12,000 MSL. (Ref. FAAH 7110.65, paragraph 9-4-2.)

Beginning at point H	35°06'20"N/118°08'03"W			
thence direct point I	35°03'50"N/118°10'00"W			
thence direct point J	34°50'00"N/118°10'50"W			
thence direct point K	34°51'00"N/118°14'03"W	Joint Use Letter of		
thence direct point L	34°56'00"N/118°21'03"W	Procedure		
thence direct point M	35°05'40"N/118°28'00"W			
thence direct point N	35°13'25"N/118°21'45"W			
Thence direct point H (the point of beginning).				

Red Rock Area: This is airspace from 4 NM southwest of the 25 NM fix from ATLIS to 4 NM southwest of the 10 NM fix from ATLIS. The protected airspace is from 11,999 MSL to 6,001 MSL. Complex aircraft can be at and below 6,000 MSL or at and above 12,000 MSL.

35°19'00"N/117°58'30"W Beginning at point G Thence direct point H 35°06'20"N/118°08'03"W Thence direct point N 35°13'25"N/118°21'45"W Thence direct point O 35°25'55"N/118°12'25"W

Thence direct point G (the point of beginning).

Bridge Area: This is airspace from 4 NM southwest of the 10NM fix from ATLIS to the Northeast boundary of the transition area. The protected airspace is from 11,999 MSL to surface. Complex aircraft can be at and above 12,000 MSL.

Beginning at point B	35°41'30"N/117°48'50"W	Ref. IYK Shelf	
Thence a 3 NM arc from point A	35°38'30"N/117°48'30"W	Ref. IYK Shelf	
to point C	35°37'30"N/117°45'00"W	Ref. IYK Shelf	
Thence direct point D	35°33'45"N/117°47'20"W	Ref. IYK Shelf	
Thence direct point E	35°28'00"N/117°47'03"W	Ref. FAAO 7400.8	
Thence direct point F	35°28'15"N/117°51'30"W		
Thence direct point G	35°19'00"N/117°58'30"W		
Thence direct point O	35°25'55"N/118°12'25"W		
Thence direct point P	35°40'20"N/118°01'20"W		
Thence direct point B (the point of beginning).			

Thence direct point B (the point of deginning).

6.2 Owens MOA/ATCAA

6.2.1 Description and Operations

The Owens MOA covers 200 feet AGL to FL180 and the ATCAA covers FL180 to FL600. The Bishop MOA underlies the northeast corner of the airspace under the Owens ATCAA. Be aware of the difference in airspace size.

Owens is typically used for the following activities:

- OT&E/RDT&E, ACM, and training by units from NAS Lemoore, NAWS China Lake, Fresno ANG, and Edwards AFB
- Crossing of several MTRs (see Figure 6-2)
- Marshalling or holding points for large-scale strikes departing AR625 into R-2508

NOTE: Owens MOA/ATCAA has the <u>highest density</u> of military use within the Complex. Aircrews should use caution in crossing the Owens Valley east to west/west to east. Typical operations run north to south with multiple aircraft operating at varying altitudes.

6.2.2 Special Considerations

Aircraft use the China Lake local altimeter.

Altitude excludes 3,000 feet AGL floor over Kings Canyon National Park, Sequoia National Park, and John Muir Wilderness Area. Altitude also excludes 1,500 feet AGL within a 3 NM radius of the Lone Pine and Independence airports.

See Chapter 2, *R-2508 Complex Description and Use*, for more details concerning the following activities:

- Sailplane
- Ultralight
- Hang gliders
- General aviation VFR Transit routes (see Figure 2-4)
- Land Management helicopters and fixed-wing aircraft
- Sequoia and Kings Canyon National Parks, and John Muir Wilderness Area (see Figure 2-5)
- Populated areas: Lone Pine, Independence, Olancha, Keeler (see Figure 2-7)
- Charted airports
- Little Lake Hunting Club

NOTE: Avoid establishing holding patterns and/or conducting ACM activities over communities within the Owens Valley.

6.2.3 Dimensions

The dimensions of the Owens MOA are:

Beginning at thence direct 37°12′00″N/118°35′03″W; 37°12′00″N/118°26′03″W; 37°02′00″N/118°20′03″W; 37°09′00″N/118°00′03″W; 36°46′00″N/118°00′03″W; 36°14′00″N/117°36′03″W;

thence along the northern and western boundary of R-2505 to

36°08'00"N/117°53'03"W;

thence direct 36°08'00"N/118°35'03"W;

Thence direct to the point of beginning.

The dimensions of the **ATCAA** are:

Beginning at 37°12'00"N/118°35'03"W; thence direct 37°12'00"N/118°00'03"W; thence direct 36°46'00"N/118°00'03"W; thence direct 36°14'00"N/117°36'03"W;

thence along the northern and western boundary of R-2505 to

36°08'00"N/117°53'03"W;

thence direct 36°08'00"N/118°35'03"W;

Thence direct to the point of beginning.

6.3 Saline MOA/ATCAA

6.3.1 Description and Operations

The Saline MOA covers 200 feet AGL to FL180 and the ATCAA covers FL180 to FL600. Saline is typically used for the following activities:

- OT&E, RDT&E, ACM, and training by NAS Lemoore, NAWS China Lake, Fresno ANG, and Edwards AFB
- Low and high-altitude refueling activities (Saline Valley)
- Crossing of several MTRs (see Figure 6-2)
- Special platform aircraft orbits

6.3.2 Special Considerations Aircraft use the China Lake local altimeter.

Altitudes do not include 3,000 feet AGL and below over Death Valley National Monument matching the line described below.

See Chapter 2, *R-2508 Complex Description and Use*, for more details about the following activities:

- Ultra-light
- General aviation VFR Transit routes (see Figure 2-4)
- Land Management helicopters and fixed-wing aircraft
- Death Valley National Park (see Figure 2-6)
- Populated areas: Stove Pipe Wells, Furnace Creek (see Figure 2-7)
- Charted airports

CAUTION: Pay specific and careful attention to the ridge crossing at Hunter Mountain that divides the Panamint and Saline MOAs. The "saddle" on the ridgeline is a narrow passage between the MOAs and is served by VR1205, which inherently possesses a high potential for a head-on collision. Use standard "rules-of-the-road" while approaching and passing through the saddle. Pilots should fly to the right side when passing through the saddle area. This helps prevent head-on collisions with aircraft passing in the opposite direction.

6.3.3 Dimensions

The dimensions of the Saline MOA and ATCAA are:

Beginning at	37°12'00"N/118°00'03"W;
thence direct	37°12'00"N/117°20'03"W;
thence direct	36°30'00"N/116°55'03"W;
thence direct	36°30'00"N/117°48'03"W;
thence direct	36°46'00"N/118°00'03"W;

Thence direct to the point of beginning.

The boundary of Death Valley National Monument within Saline is:

Beginning at	37°01'19"N/117°13'39"W;
thence direct	37°01'19"N/117°13'50"W;
thence direct	37°05'01"N/117°18'54"W;
thence direct	37°05'05"N/117°33'47"W;
thence direct	36°58'57"N/117°33'47"W;
thence direct	36°58'56"N/117°34'05"W;
thence direct	36°53'55"N/117°34'11"W;
thence direct	36°53'51"N/117°35'16"W;
thence direct	36°51'10"N/117°35'16"W;
thence direct	36°51'08"N/117°36'20"W;
thence direct	36°47'58"N/117°36'18"W;
thence direct	36°47'51"N/117°37'07"W;
thence direct	36°40'21"N/117°37'08"W;

thence direct 36°40'21"N/117°36'03"W: thence direct 36°37'45"N/117°36'05"W; thence direct 36°37'45"N/117°31'44"W; thence direct 36°36'52"N/117°31'44"W; thence direct 36°36'56"N/117°30'53"W; thence direct 36°36'38"N/117°30'26"W; thence direct 36°36'31"N/117°29'54"W; thence direct 36°35'54"N/117°29'43"W; thence direct 36°35'27"N/117°28'59"W; thence direct 36°35'29"N/117°28'41"W; thence direct 36°34'21"N/117°28'32"W; thence direct 36°33'29"N/117°28'45"W; thence direct 36°32'39"N/117°30'16"W; thence direct 36°31'56"N/117°30'08"W; thence direct 36°31'29"N/117°28'20"W; thence direct 36°30'16"N/117°25'34"W; thence direct 36°30'00"N/117°25'35"W.

6.4 Panamint MOA/ATCAA

6.4.1 Description and Operations

The Panamint MOA covers 200 feet AGL to FL180, and the ATCAA covers FL180 to FL600. Panamint is typically used for the following activities:

- Support of R-2502N, R-2502E, and R-2524 operations by Nellis AFB, NAWS China Lake, Fresno ANG, and Edwards AFB
- OT&E, RDT&E, ACM, low-altitude training, and large-scale exercises
- Crossing of several MTRs (see Figure 6-2)
- Low and high-altitude refueling
- UAS Transitions to and from Nellis AFB at FL190 and FL200

6.4.2 Special Procedures

Aircraft use the China Lake local altimeter.

The MOA excludes 1,500 feet AGL and below within a 3 NM radius of the Trona airport and 3,000 feet AGL and below over 1977 boundaries of Death Valley National Monument north and east of the line described below.

See Chapter 7, *R-2508 Complex Description and Use*, for more details about the following activities:

- Ultralight
- General aviation VFR Transit routes (see Figure 2-4)
- Land Management helicopters and fixed-wing aircraft
- Death Valley National Park (see Figure 2-6)
- Populated areas: Trona (see Figure 2-7)
- Charted airports
- Trona CFA/Trona Corridor
- Panamint Valley Mining (blasting)
- Severe Weather Area (4) (see subsection 5.2.1)

CAUTION: Pay specific and careful attention to the ridge crossing at Hunter Mountain that divides the Panamint and Saline MOAs. The "saddle" on the ridgeline is a narrow passage between the MOAs and is served by VR1205, which inherently possesses a high potential for a head-on collision.

Use standard "rules-of-the-road" while approaching and passing through the saddle. Pilots should fly to the right side when passing through the saddle area. This helps prevent head-on collisions with aircraft passing in the opposite direction.

6.4.3 Dimensions

The dimensions of the **Panamint MOA and ATCAA** are:

Beginning at 36°30'00"N/117°48'03"W; thence direct 36°30'00"N/116°55'03"W; thence direct 35°34'30"N/116°23'33"W;

thence along the northern boundary of R-2502N, the eastern, northern, and western boundaries of R-2524, and the northwestern boundary of R-2505 to

35°19'20"N/117°38'33"W;

thence direct 35°21'00"N/117°38'33"W; thence direct 35°39'15"N/117°29'26"W;

thence along the eastern and northern boundary of R-2505 to

36°14'00"N/117°36'03"W;

Thence direct to the point of beginning.

The boundary of Death Valley National Monument within Panamint is:

Beginning at	36°30'00"N/117°25'35"W;
thence direct	36°29'46"N/117°25'36"W;
thence direct	36°27'14"N/117°22'01"W;
thence direct	36°25'41"N/117°22'01"W;
thence direct	36°25'34"N/117°20'58"W;
thence direct	36°26'16"N/117°19'11"W;
thence direct	36°25'00"N/117°18'36"W;
thence direct	36°25'10"N/117°17'57"W;
thence direct	36°24'15"N/117°17'23"W;
thence direct	36°23'48"N/117°15'36"W;
thence direct	36°13'57"N/117°15'33"W;
thence direct	36°13'55"N/117°09'09"W;
thence direct	36°08'44"N/117°09'04"W;
thence direct	36°08'40"N/117°09'04"W;
thence direct	36°06'58"N/117°03'47"W;
thence direct	36°05'54"N/117°04'33"W;
thence direct	36°05'28"N/117°03'54"W;
thence direct	36°01'42"N/117°02'34"W;
thence direct	35°58'53"N/117°04'31"W;
thence direct	35°58'37"N/117°05'17"W;
thence direct	35°57'13"N/117°06'45"W;
thence direct	35°55'23"N/117°06'35"W;
thence direct	35°54'11"N/117°05'24"W;
thence direct	35°53'10"N/117°01'39"W;
thence direct	35°52'54"N/116°55'21"W;
thence direct	35°47'44"N/116°55'22"W;
thence direct	35°47'44"N/116°36'05"W;
thence direct	35°39'03"N/116°36'01"W;
thence direct	35°39'03"N/116°26'06"W.

7.0 Operating Procedures for Peripheral MOAs/ATCAAs

This chapter discusses the operating procedures for the following MOAs and ATCAAs:

- 7.1 Bakersfield (MOA and ATCAA)
- 7.2 Barstow (MOA and East & West ATCAAs)
- 7.3 Bishop (MOA)
- 7.4 Buckhorn (MOA and ATCAA)
- 7.5 Daggett Shelf
- 7.6 Deep Springs (ATCAA)
- 7.7 Porterville (MOA and ATCAA)
- 7.8 Shoshone (MOA and North & South ATCAAs)

This chapter first discusses general information relating to all peripheral MOAs and ATCAAs, and then includes the following for each area, as needed:

- Scheduling
- Special Procedures
- Dimensions

7.1 Bakersfield (MOA and ATCAA)

The Bakersfield MOA covers 2,000 feet AGL to FL180, while the ATCAA covers FL180 to FL600 (see Figures 4-1 and 4-2). Bakersfield is outside of R-2508 but may be scheduled in conjunction with Isabella Work Area operations.

7.1.1 Scheduling

The Bakersfield MOA/ATCAA must be scheduled in advance with CCF to ensure actions are pre-coordinated with Los Angeles or Oakland Air Route Traffic Control Center (ARTCC). Scheduled events must additionally request the Bakersfield MOA/ATCAA real time with Joshua Approach.

The MOA is activated intermittent by NOTAM, aircrews must provide a 3 hour notice at minimum in order to issue NOTAM, preferably request day prior.

7.1.2 Special Procedures

For both the MOA and ATCAA, use the Edwards AFB local altimeter.

7.1.3 Dimensions

Both the MOA and the ATCAA share the same dimensions:

Beginning at	35°40'00"N/118°51'03"W;
thence direct	35°40'00"N/118°35'03"W;
thence direct	35°15'00"N/118°35'03"W;
thence direct	34°56'00"N/118°21'03"W;
thence direct	35°14'00"N/118°42'03"W;

Thence direct to the point of beginning.

7.2 Barstow (MOA and East & West ATCAAs)

The Barstow MOA covers 200 feet AGL to FL180. Both Barstow East and Barstow West ATCAAs cover FL180 to FL600 (see Figures 4-1 and 4-2). Barstow is used generally for the following purposes:

- Flight test operations at Edwards AFB
- Helicopter and fixed wing aircraft entering, exiting, or awaiting entry into R-2502N and R-2502E
- Military traffic on VR1217/VR1218 (see Figure 6-2)

7.2.1 Scheduling

Times of use are Monday to Friday, 0600–2200. Other times by NOTAM.

7.2.2 Special Procedures

For Barstow MOA and ATCAAs, use the Edwards AFB local altimeter.

Aircrews operating in Barstow or Shoshone must ensure that they request work areas Barstow East, Barstow West, Shoshone North, or Shoshone South ATCAA airspace in conjunction with the appropriate lower MOA airspace when needed.

The ATCAAs over the Barstow MOA have a different boundary than the airspace underneath (see Figures 4-1 and 4-2). Aircrews must be aware of these boundary differences to prevent spillouts into LA ARTCC airspace.

Aircrews requiring <u>FL240 and above within Barstow East ATCAA</u> must request those altitudes <u>real time</u> with Joshua Approach, and can expect a maximum of 15-minute delay in receiving clearance.

7.2.3 Dimensions

For the Barstow MOA, the dimensions are:

Beginning at 35°07'00"N/116°34'03"W; thence direct 35°01'20"N/116°41'03"W; thence direct 34°56'20"N/117°09'03"W;

Thence along the eastern border of R-2515 and the southern boundary of R-2502E to the point of beginning.

For the Barstow East ATCAA, the dimensions are:

Beginning at	35°07'00"N/116°47'48"W;
thence direct	35°07'00"N/116°34'03"W;
thence direct	35°01'20"N/116°41'03"W;
thence direct	34°58'30"N/116°57'48"W;

Thence direct to the point of beginning.

For the Barstow West ATCAA, the dimensions are:

Beginning at	35°06'30"N/116°58'43"W;
thence direct	35°08'50"N/116°48'43"W;
thence direct	35°07'00"N/116°47'48"W;
thence direct	34°58'30"N/116°57'48"W;
thence direct	34°56'20"N/117°09'03"W;

Thence direct to the point of beginning.

7.3 Bishop (MOA)

The Bishop MOA covers 200 feet AGL to FL180 (see Figure 4-1). Bishop MOA is located in the northeast corner of the Owens Work Area.

7.3.1 Scheduling

Bishop MOA must be scheduled in advance with CCF to ensure actions are pre-coordinated with LA or Oakland ARTCC. Aircrews must request use of the Bishop MOA real time with Joshua Approach.

Times of use are Monday to Friday, 0600–2200. Other times by NOTAM.

7.3.2 Special Procedures

For the Bishop MOA, use the Bishop local altimeter when in use by Oakland ARTCC. Use the China Lake local altimeter when in use by High Desert TRACON/LA ARTCC.

7.3.3 Dimensions

The dimensions of the MOA are:

Beginning at	37°12'00"N/118°26'03"W;
thence direct	37°12'00"N/118°00'03"W;
thence direct	37°09'00"N/118°0 5'3 3"W;
thence direct	37°02'00"N/118°20'03"W;

Thence direct to the point of beginning.

7.4 Buckhorn (MOA and ATCAA)

The Buckhorn MOA covers 200 feet AGL to FL180, while the ATCAA covers FL180 to FL600 (see Figure 4-1 and 4-2). Buckhorn is used extensively for test missions at Edwards AFB.

7.4.1 Scheduling

Times of use are Monday to Friday, 0600–2200. Other times by NOTAM.

7.4.2 Special Procedures

For both the MOA and the ACTAA, aircraft use the Edwards AFB local altimeter.

7.4.3 Dimensions

The dimensions of both the MOA and the ATCAA are:

Beginning at 34°49'40"N/118°05'48"W;

thence along the southern boundary of R-2515 to

34°51'17"N/117°26'03"W; thence direct 34°49'30"N/117°26'03"W; thence direct 34°46'30"N/117°35'03"W; thence direct 34°46'00"N/118°00'03"W; thence direct 34°48'00"N/118°05'48"W;

Thence direct to the point of beginning.

7.5 Daggett Shelf

The Daggett Shelf consists of Barstow East ATCAA, R-2502E, and the portion of R-2508 that coincides with R-2502E, FL240 and above (see highlighted portion of Figure 2-1). It was established by a Letter of Agreement (LOA) to provide FAA relief for control of IFR traffic through the Daggett/Hector Corridor.

7.5.1 Command and Control

The Daggett Shelf, along with Shoshone South ATCAA airspace, remains under LA ARTCC control until Joshua Approach requests and receives control.

7.5.2 Scheduling

Aircrews requiring one or more of these areas that comprise the Daggett Shelf or Shoshone South ATCAA, FL240 or above, shall request the area(s) and altitudes from Joshua Approach and should expect up to a 15 minute delay for the transfer of airspace control from LA ARTCC to Joshua Approach.

7.5.3 Special Procedures

DO NOT enter any portion of the Daggett Shelf or Shoshone South until Joshua Approach issues specific clearance.

7.6 Deep Springs (ATCAA)

The Deep Springs ATCAA covers FL240 to FL600 (see Figure 4-2). It borders the northern border of the Saline ATCAA.

7.6.1 Scheduling

Deep Springs ATCAA must be scheduled in advance with CCF to ensure activities are precoordinated with LA and Oakland ARTCC.

7.6.2 Special Procedures

Aircraft use the China Lake local altimeter.

Scheduled events must additionally request the Deep Springs ATCAA real time with Joshua Approach.

7.6.3 Dimensions

The dimensions of the ATCAA are:

Beginning at 37°12'00"N/118°00'03"W; thence direct 37°30'00"N/118°00'03"W; thence direct 37°30'00"N/117°30'03"W; thence direct 37°12'00"N/117°20'03"W;

Thence direct to the point of beginning.

7.7 Porterville (MOA and ATCAA)

The Porterville MOA covers 2,000 feet AGL to FL180, and the ATCAA covers FL180 to FL600 (see Figures 4-1 and 4-2). Porterville is outside of the R-2508 but may be scheduled in conjunction with Isabella Work Area.

7.7.1 Scheduling

Porterville MOA/ATCAA must be scheduled in advance with CCF to ensure activities are precoordinated with LA or Oakland ARTCC. Scheduled events must additionally request the Porterville MOA/ATCAA real time with Joshua Approach.

The MOA is activated intermittent by NOTAM, aircrews must provide a 3 hour notice at minimum in order to issues a NOTAM, preferably request day prior.

7.7.2 Special Procedures

Aircraft based at NAS Lemoore use the Fresno local altimeter. All other aircraft use the China Lake local altimeter.

Scheduled events must additionally request the Porterville MOA/ATCAA real time with Joshua Approach.

7.7.3 Porterville MOA/ATCAA Dimensions

The dimensions of both the MOA and the ATCAA are:

Beginning at 36°08'00"N/119°00'03"W; thence direct 36°08'00"N/118°35'03"W; thence direct 35°40'00"N/118°35'03"W; thence direct 35°40'00"N/118°51'03"W;

Thence direct to the point of beginning.

7.8 Shoshone (MOA & North/South ATCAAs)

The Shoshone MOA covers 200 feet AGL to FL180. The North and South ATCAAs cover FL180 to FL600 (see Figures 4-1 and 4-2). Shoshone MOA/ATCAA airspace is used for the following types of operations:

- OT&E, ACM, low-altitude training, and large-scale exercises (usually in conjunction with Panamint)
- Low-altitude tanking operations in support of large-scale exercises
- Crossing of several MTRs (see Figure 6-2)

7.8.1 Scheduling

Schedule through CCF. Times of use are Monday to Friday, 0600–2200. Other times by NOTAM.

7.8.2 Special Procedures

Aircraft use the China Lake local altimeter.

Aircrews must request use of the Shoshone MOA and ATCAAs real time with Joshua Approach. Aircrews operating in Barstow or Shoshone must ensure that they request work areas Barstow East, Barstow West, Shoshone North, or Shoshone South ATCAA airspace in conjunction with the appropriate lower MOA airspace when needed.

The ATCAAs over the Shoshone MOA have different boundaries than the airspace underneath (see Figures 4-1 and 4-2). Aircrews must be aware of these boundary differences to prevent spill outs into LA ARTCC airspace.

Also, altitudes are restricted below 1,500 feet AGL within a 3 NM radius of the Shoshone airport and below 3,000 feet AGL over Death Valley National Monument north and west of the line indicated below.

Aircrews requiring FL240 and above within Shoshone South ATCAA must request those altitudes <u>real time</u> with Joshua Approach. Aircrews should expect a maximum of 15-minute delay in receiving clearance to operate above FL240.

7.8.3 Shoshone Dimensions

The dimensions of the MOA are:

Beginning at	36°30'00"N/116°55'03"W;
thence direct	36°30'00"N/116°47'03"W;
thence direct	36°06'00"N/116°18'03"W;
thence direct	35°39'00"N/115°53'03"W;
thence direct	35°18'45"N/116°18'48"W;
thence direct	35°28'22"N/116°18'48"W;
thence direct	35°34'30"N/116°23'33"W;

Thence direct to the point of beginning.

The boundary of Death Valley National Monument within Shoshone is:

Beginning at	35°39'03"N/116°26'06"W;
thence direct	35°39'03"N/116°21'48"W;
thence direct	35°48'14"N/116°21'49"W;
thence direct	35°48'11"N/116°29'41"W;
thence direct	35°52'17"N/116°29'43"W;
thence direct	35°58'22"N/116°26'22"W;
thence direct	35°58'23"N/116°35'47"W;
thence direct	36°10'08"N/116°35'47"W;
thence direct	36°10'11"N/116°38'58"W;
thence direct	36°17'57"N/116°39'01"W;
thence direct	36°17'58"N/116°40'33"W;
thence direct	36°18'30"N/116°41'05"W;
thence direct	36°24'54"N/116°41'04"W;
thence direct	36°24'54"N/116°40'51"W.

The dimensions of the Shoshone North ATCAA are:

Beginning at	36°30'00"N/116°55'03"W;
thence direct	36°30'00"N/116° 4 77'03"W;
thence direct	36°06'00"N/116°18'03"W;
thence direct	35°44'15"N/115°57'48"W;
thence direct	35°28'35"N/116°18'48"W;
thence direct	35°34'30"N/116°23'33"W;

Thence direct to the point of beginning.

The dimensions of the Shoshone South ATCAA are:

Beginning at	35°44'15"N/115°57'48"W;
thence direct	35°39'00"N/115°53'00"W;
thence direct	35°18'45"N/116°18'46"W;
thence direct	35°28'35"N/116°18'46"W;

Thence direct to the point of beginning.

8.0 Operating Procedures for Individual Ranges/Restricted Areas

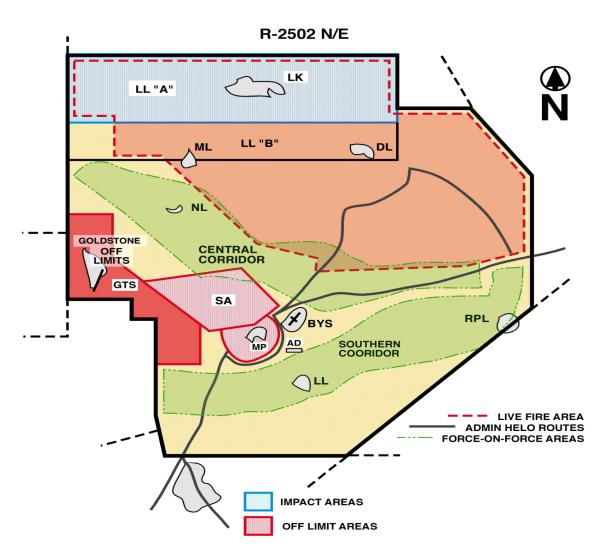
This chapter discusses the operating procedures for the following restricted areas:

- 8.1 R-2502N, R-2502E, National Training Center, Fort Irwin
- 8.2 R-2505, Naval Air Warfare Center, Weapons Division, China Lake
- 8.3 R-2506, Naval Air Warfare Center, Weapons Division, China Lake
- 8.4 R-2524, Naval Air Warfare Center, Weapons Division, China Lake
- 8.5 R-2524, Superior Valley Tactical Training Range, Naval Air Warfare Center, Weapons Division, China Lake
- 8.6 R-2515, Air Force Flight Test Center, Edwards AFB

8.1 R-2502N, R-2502E, National Training Center, Fort Irwin

R-2502N/R-2502E consists of five separate areas and purposes (see Figure 8-1):

	Area	Purpose	
Southern Engagement Corridor		Force-on-Force battle simulation area	
2. Central Engagement Corridor		Force-on-Force battle simulation area	
3. Live Fire Exercise Corridor		Area contains computerized, pop-up, direct-fire artillery, and close-air-support (CAS) targets. During a live-fire exercise, actual battle conditions are closely simulated with artillery fire, tanks, and troops advancing against computerized arrays supported by attack helicopters and with jet aircraft CAS targets.	
	h Lake Air Gunnery Range h portion of R-2502N)	Maneuvering by Army, Air Force, and Navy flying units providing CAS during rotational periods.	
Beginning at 35°37'45"N/116°55'23"W, thence direct 35°37'45"N/116°29'43"W, thence direct 35°32'53"N/116°29'43"W, thence direct 35°32'53"N/116°55'23"W.		During non-rotational periods, overflight of Leach Lake must be scheduled as outlined in subsection 8.1.2.	
5. Goldstone Deep Space Tracking Facility (western boundary of R-2502N)		Intense electromagnetic and other radiation hazards. Avoid overflight below 15,000 feet MSL. When Goldstone is making high-power transmissions or is involved in a critical/sensitive event, the area of avoidance is increased. During these times, information can be obtained from Daily Brief Sheet. Real-time coordination can be accomplished by contacting Joshua Approach, China Control, or Sundance. Broadband jamming and aeronautical telemetry in the 2200–2290 MHz band are not allowed within line of sight of Goldstone without prior scheduling through the Western Area Frequency Coordinator, Point Mugu. Radio frequency emissions in the 2290–2300 MHz and 8400-8450 MHz bands are not allowed within line of sight of Goldstone.	



AD - AMMO DUMP

BYS - BICYCLE LAKE

DL - DRINKWATER LAKE

GTS - GOLDSTONE AIRSTRIP

LK - LEACH LAKE

LL "A" - LEACH LAKE IMPACT

LL "B" - LEACH LAKE BRAVO

ML - McLEAN LAKE

MP - MAIN POST

RPL - RED PASS LAKE

SA - SMALL ARMS RANGES

B1390.01

Figure 8-1. R-2502 Complex.

8.1.1 Command and Control

Aircraft must be in contact with and under the control of one of the following agencies:

Army Airspace Information Center (AIC) Fort Irwin "Desert Radio"	 AIC is the primary control for R-2502N and R-2502E. AIC is operational 24 hours/7 days. Frequencies: UHF 281.45; VHF 118.175; FM 41.50 Initial contact with Desert Radio is required prior to entering R-2502N or R-2502E.
NTC Airspace Control Center (NACC) Fort Irwin (NACC/Sundance)	 NACC/Sundance is a multi-function Air Force element that serves as a focal point for close-air support activities. Functions include airspace procedural control and direct airspace coordination/de-confliction with Operations Group and AIC.
	 Manned 1 hour prior to the first take off time from Nellis AFB until 30 minutes past the last flight's departure from R-2502N/E, or as required. If a flight is approved and Sundance is not operating, contact Desert Radio.

8.1.2 Scheduling

Requests for use of ranges and training areas will be submitted to Range Scheduling no later than 15 working days prior to the desired use date.

- All aircraft operations within R-2502N/E require coordination with Bicycle Lake Army Field.
- Contact CCF to schedule the MOAs for entry and exit.

Prior Permission Required (PPR) should be obtained from Bicycle Lake Army Air Field (AAF) 72 hours before operations to allow for required coordination.

Function	Hours of Operation	Contact Numbers
Scheduling (Bicycle Lake AAF)	24 hours/7 days a week	DSN 470-4320 / 6816 (760) 380-4320 / 6816 Fax: DSN 470-6368 (760) 380-6368
Installation Aviation Officer	0800–1600 M-F	DSN 470-5852/4072 (760) 380-5852/4072 Fax: DSN 470-6368 (760) 380-6368

8.1.3 Special Procedures

Green Flag aircrews deploying in support of NTC Fort Irwin exercises shall receive a local orientation briefing before conducting NTC Fort Irwin operations. The briefing will be conducted by the 549 CTS at Nellis AFB (DSN 682-4262/4060/5561).

Familiarization rides in R-2502N/E will be flown in Southern/Central/Live-Fire Corridors before CAS missions are flown. All helicopter aircrews will be briefed by the NTC Installation Aviation Safety Officer (IASO) prior to flight in R2502N and R2502E.

Coordination Altitudes

- **Fixed-wing aircraft:** remain above 3000 feet AGL unless they receive specific authorization from Desert Radio or Sundance/NACC.
- **Helicopters:** remain below 3000 feet AGL unless coordinated and approved by Desert Radio or Sundance/NACC.

Additional restrictions as follows:

- Overflight of NTC Fort Irwin cantonment and Ammo Supply Point (NU 290 980) is prohibited.
- Overflight of Bicycle Lake AAF with ordnance is prohibited.
- Overflight of Bicycle Lake AAF by fixed-wing aircraft is restricted to above 5,500 feet MSL unless coordinated and approved by AIC. Air Warrior aircraft may request approval through Sundance.
- Overflight of Goldstone area must be coordinated with Bicycle Lake AAF. Scheduled fixed wing operations in Leach Lake allow aircraft operations down to the surface, unless otherwise restricted by AIC.

Helicopter Operations

Coordinate all helicopter entries by PPR. Schedulers will receive a briefing at that time on entry procedures. Coordinate and schedule the local area briefing at Bicycle Lake in advance. All helicopters will land at Bicycle Lake AAF for a local area briefing before further flight on the reservation.

Helicopters shall monitor at least one AIC radio frequency at all times and will be provided with current range and fixed-wing traffic information as well as flight following service.

8.2 R-2505, Naval Air Warfare Center, Weapons Division, China Lake

Restricted Area 2505 extends from surface to unlimited on a continuous basis and is subdivided into five primary ranges (see Figure 8-2). The primary mission of these ranges is the Research, Development, Test, and Evaluation (RDT&E) of weapons and weapons systems.

Located within R-2505 are six bombing ranges, one guided-missile range, and numerous ground ranges and arenas. The six bombing ranges contain instrument targets for air-to-surface, air-to-air, and surface-to-air firings. Unmanned Aerial Systems (UAS) are operated within the confines of R-2505 on a regular basis.

The target complex in the Coso and Baker Ranges contains targets for air-to-surface bombing and strafing by fleet and development activities. A rocket engine test complex and explosives test complex for experimental rocket engines and warheads occupies the southeast corner of the George Range complex. A test parachute drop area is also located in George Range.

Armitage Airfield is located within the southern part of the R-2505 ranges and requires specific entry and departure procedures (see FLIP-AP1) to avoid restricted range activities.

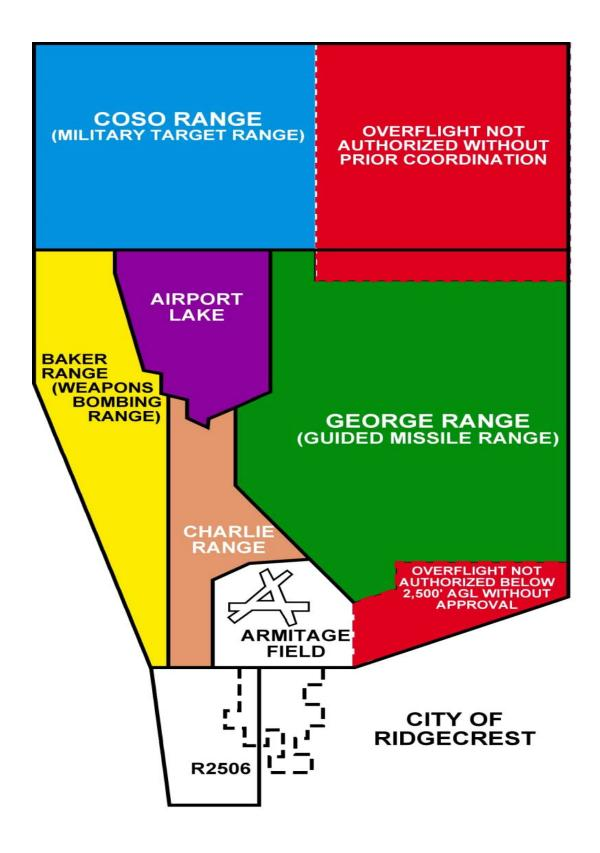
8.2.1 Command and Control

The separate ranges within R-2505 each have a designated mission frequency. Depending on the type of mission, range controllers will either monitor the mission or provide precision vectors and range asset coordination.

All aircraft using R-2505 and R-2524 ranges will check in with the Airspace Surveillance Center (ASC), call sign "China Control," on the appropriate frequency.

CHINA CONTROL will:

- Issue all pertinent information
- Advise the aircraft to check in with the appropriate test conductor
- Continue to monitor mission frequency
- Provide radar advisory service.



B1390.02

Figure 8-2. R-2505 Ranges.

8.2.2 Scheduling

Request use of R-2505 through the Test Management Office or by message in accordance with current Range Use and Deployment directives.

Schedule required R-2508 Complex work areas (to access R-2505) with the CCF.

A Test Manager will be assigned to coordinate approval for the requested use. Test Manager Support will include the following, as appropriate:

- Developing and approving a test plan
- Providing guidance about reimbursement costs for China Lake support
- Scheduling appropriate China Lake airspace and range assets
- Scheduling airspace, range, and course rules briefings, as required

If requesting airspace use only over R-2505, contact the Range Scheduling Office. All aircrews scheduled to operate in R-2505 must be briefed before operating in R-2505.

Function	Hours of Operation	Contact Numbers
Scheduling	0700–1700 M-TH 0700–1600 F (non- civilian payday)	DSN 437-6800 (760) 939-6800 Fax: DSN 437-6950 (760) 939-6950
Test Management Office	0700–1700 M-TH 0700–1600 F (non- civilian payday)	DSN 437-6807 (760) 939-6807 Fax: DSN 437-6950 (760) 939-6950
Airspace Surveillance Center (ASC) "China Control"	0700–1700 M-TH 0700–1600 F (non- civilian payday)	DSN 437-6808/9 (760) 939-6808/9 Fax: DSN 437-6927 (760) 939-6927

8.2.3 Special Procedures

PPRs are necessary to land at Armitage Field. To obtain a PPR and to arrange for transient support services, contact the Fleet Liaison Office (DSN 437-5523/5464).

8.3 R-2506, Naval Air Warfare Center, Weapons Division, China Lake

R-2506 is restricted from the surface to 6,000 feet MSL (1,400–3,700 feet AGL from the highest and lowest obstructions, respectively) from sunrise to sunset, Monday through Friday (see Figure 8-3).

The primary mission is to provide airspace to maneuver for high-speed, low-altitude run-in flights to targets located within R-2505. This area is also used to route noise-abatement departures from Armitage Field on a non-interference basis.

8.3.1 Command and Control

Radar advisory service for R-2505 range activities utilizing R-2506 is provided by the China Control, 301.0 MHz.

8.3.2 Scheduling

R-2506 is scheduled using the same procedures as for R-2505.

8.3.3 Special Procedures

For real-time transit of R-2506, contact China Control on 301.0/128.25 MHz.

If unable to contact China Control, contact NID Tower on 340.2/120.15 MHz.

8.4 R-2524, Naval Air Warfare Center, Weapons Division, China Lake

Restricted Area 2524 extends from surface to unlimited on a continuous basis and encompasses the Superior Valley and the Mojave B North target area (see Figure 8-3).

The Electronic Combat Range (ECR), with its complexes known as ECHO Range, is located throughout R-2524 and provides a simulated hostile land and sea surface-to-air weapons installation. The instrumented range supports RDT&E, Radar Warning Receiver (RWR) systems, Anti-Radiation Missile (ARM) systems, and electronic warfare training. Most ECHO missions require full use of R-2524.

Mojave B North target area (located in the northern part of R-2524) contains two convoy targets and a simulated airfield with aircraft targets that are for use with inert ordnance only.

8.4.1 Command and Control

ECHO Range provides a test team for control of test/mission aircraft and control of ground-based threat simulation in accordance with test parameters.

All aircraft using R-2524 ranges will check in with China Control, on the appropriate frequency. China Control will:

- Issue all pertinent information
- Advise the aircraft to check in with the appropriate test conductor
- Continue to monitor mission frequency
- Provide radar advisory service

Additional control for Mojave B North consists of a ground or airborne safety observer.

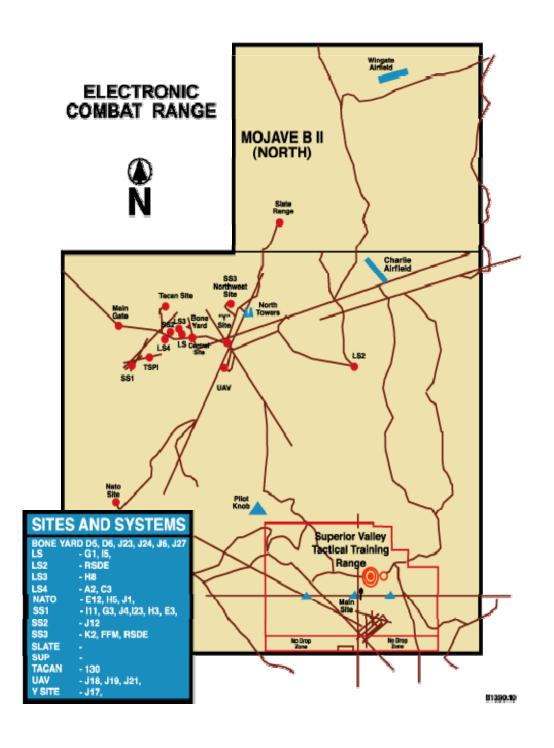


Figure 8-3. R-2524 ECR and Superior Valley Ranges.

8.4.2 Scheduling

Requests for use of ECHO range will be made by contacting the ECR Test Management Branch or by message in accordance with current Range Use and Deployment directives. Request for use of R-2524 (airspace only) should be forwarded directly to the ECR Scheduling Office.

Real-time requests for overflight may be made through Joshua Approach or China Control.

Function	Hours of Operation	Contact Numbers	
ECR Scheduling	0630–1630 M-TH	DSN 437-9128 (619) 939-9128 Fax: DSN 437-9152 (619) 939-9152	
Test Management Office	0630–1630 M-TH	DSN 437-9149 (619) 939-9149	

In all cases, except requests for airspace only, a Test Manager will be assigned to coordinate and obtain approval, as appropriate. The Test Manager will aid in developing a test plan, providing range cost information, and coordinating scheduling of airspace and range assets.

NOTE: Transit to and from R-2524 and Arbitrage Field requires scheduling and a Work Area Clearance.

8.4.3 Special Considerations

R-2524 is bordered on the south and east by other restricted areas and on the west and north by Panamint MOA/ATCAA. Normal transit to and from R-2524 through adjacent Complex airspace requires appropriate scheduling and approval in accordance with procedures outlined in Chapters 6, 7, and 8, depending on the area.

Aircrews must schedule the surrounding R-2508 Complex work areas with CCF.

8.5 R-2524, <u>Superior Valley Tactical Training Range</u>, Naval Air Warfare Center, Weapons Division, China Lake

The Superior Valley Tactical Training Range (see Figure 8-3) is located within R-2524, about 41 miles southeast of the main Naval Air Weapons Station (NAWS) complex. The range is operated by the NAWCWD and has approximately 76 square miles of secluded land and airspace. The area is restricted from surface to unlimited on a continuous basis.

Superior Valley coordinates are:

```
Beginning at 35°15'56"N/117°12'27"W; thence direct 35°25'00"N/117°12'27"W; thence direct 35°25'00"N/116°55'23"W; thence direct 35°15'56"N/116°55'23"W; thence direct to the point of beginning.
```

The Superior Valley Tactical Training Range has over 60 diverse targets, including surface-to-air missiles (SAMs), anti-aircraft artillery (AAA), and convoy targets. All targets are available for inert ordnance delivery only.

The Range consists of a Range Operations Center, a main control tower, two flank towers, a photovoltaic power production facility, a helicopter pad, a target storage facility, and four main targeting areas:

- Northwest Target Complex
- Conventional and Alternate Bombing Circles
- Southeast Airfield Target Complex
- Low and High-Angle Strafe Pit

8.5.1 Command and Control

The Range Control Officer (RCO) controls range entry and departures, supervises air operations, monitors safety, and allocates the use of the target complexes within the range.

NOTE: China Control may use altitude restrictions to de-conflict other scheduled flights in R-2524.

8.5.2 Scheduling

The Superior Valley Range Manager will schedule all daily activity at the Superior Valley Range. The normal working hours of the ECR are M-F, 0630 (LCL)–1630 (LCL).

Range scheduling for U.S. Navy Fleet users will be provided to the ECR Test Operations Branch **10 days** before the week requested by SFWSP, NAS Lemoore, CA. NAS Lemoore squadrons will have priority up to the 10-day deadline. Remaining range periods will be made available to other agencies after the 10-day deadline.

Cancellation should be made no later than 48 hours before the flight. Scheduling of Superior Valley does not include the remaining R-2524 airspace. Requests for use of R-2524 airspace will be coordinated on a not-to-interfere basis.

Request for use of R-2524 assets in conjunction with Superior Valley must be coordinated with an ECR Test Manager.

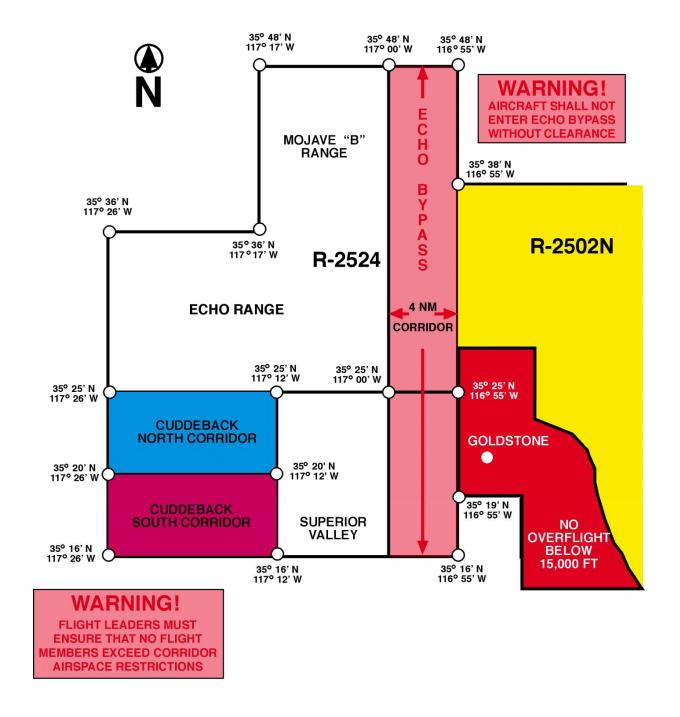
8.5.3 Special Considerations

Superior Valley is bordered on the north and west by R-2524, on the east by R-2502N and on the south by R-2515.

Normal transit to Superior Valley through R-2524 is through the Cuddeback North/South corridors or the Echo Bypass (see Figure 8-4).

Transit through adjacent Complex airspace and restricted areas requires appropriate scheduling and approval in accordance with procedures outlined in Chapters 6, 7, and 8.

NOTE: Aircrews must coordinate non-standard ingress/egress routes when scheduling the ranges.



B1390.09

Figure 8-4. R-2524 Bypasses.

8.6 R-2515, Air Force Flight Test Center, Edwards AFB

Restricted Area 2515 extends from surface to unlimited on a continuous basis (see Figure 8-5). The area encompasses Edwards AFB and extends north and east to the borders of R-2524 and R-2502N. It also includes the "Golden Triangle."

The Golden Triangle (see Figure 8-5) is a portion of R-2515 that extends north of the westerly extension of the southern boundary of R-2524. Units requiring this area for transition in and out of R-2524 will schedule the requirement with CCF.

Coordinates for the Golden Triangle are:

Beginning at 35°27'40"N/117°26'03"W thence direct 35°15'56"N/117°26'03"W thence direct 35°15'56"N/117°43'41"W thence to the point of beginning.

R-2515 contains various instrument ranges and special-use areas (spin areas, supersonic corridors, drop zones, etc.). The area is used for a variety of flight test operations that require a high degree of eyes-in-the-cockpit flying. UASs are also flown in the area.

Each aircrew is responsible for remaining clear of special-use areas. This requires detailed knowledge of the area and is the basis for outside users being briefed and scheduled.

Detailed descriptions of the various special-use areas are provided in AFFTC Instruction 11-1. Users can obtain a copy from the R-2515 Airspace Manager.

Special use areas within R-2515 may be scheduled for use by non-AFFTC aircraft. An airspace briefing from the Airspace Manager is required. Availability is based upon higher priority AFFTC missions. Some reimbursable costs may be imposed.

8.6.1 Command and Control

SPORT (272.0/132.75 MHz) provides boundary calls, radar traffic, and safety advisories to all participating aircraft within R-2515. Pre-mission briefing is required with SPORT (DSN 527-3928/6184) prior to flying test missions or using special-use areas within R-2515. Mission details must be thoroughly coordinated to ensure adequate briefings are obtained concerning airspace use and scheduled mission profiles.

Repeated use of R-2515 airspace to conduct flight operations or transit requires a LOA with AFFTC. Limited periods of use may be permitted without formal written agreement when deemed appropriate by AFFTC. The R-2515 Airspace Manager is the initial coordination POC.

All non-AFFTC sponsored aircraft, military or civilian, that have a requirement to operate from Edwards AFB on any type of support mission—regardless of agency or project being supported—must contact the 412TW/RMX by message or phone (DSN 525-9245 or 661-275-9245) at least 20 days before the mission for approval and assignment of a sponsor or project officer.

8.6.2 Scheduling

Scheduling information is as follows:

Function	Hours of Operation	Contact Numbers
AFFTC Resource Operations Center	0600–1700 M-F	DSN 527-3940 / 4110 (661) 277-3940 / 4110 Fax: DSN 527-9785 (661) 277-9785
Airspace Management Office	0600–1730 M-F	DSN 527-2446 / 4453 (661) 277-2446 / 4453 Fax: DSN 527-4462/5544 (661) 277-4462/5544

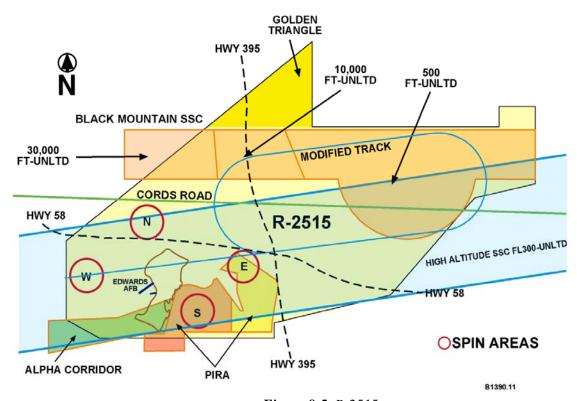


Figure 8-5. R-2515.

8.6.3 Special Procedures

Participating aircraft are VFR crossing the R-2515 boundary.

A PPR is required for landing at Edwards AFB. To obtain a PPR and airspace briefing, contact Edwards AFB Base Operations (DSN 527-2222 or 661-277-2222). Consult FLIP AP1 for further restrictions and information for landing at Edwards AFB. Also, an R-2508 Complex briefing may be obtained from the CCF (DSN 527-2508 or 661-277-2508).



Appendix A: Glossary of Abbreviations, Acronyms, and Terms

This appendix lists and describes the acronyms and abbreviations used in the handbook.

Item	Meaning	Item	Meaning
AAA	Anti-Aircraft Artillery	ССВ	Complex Control Board
AAF	Army Air Field	CCF	R-2508 Central
ACM	Air Combat Maneuvering	CFA	Coordinating Facility Controlled Firing Area
AFB	Air Force Base	DoD	Department of Defense
AFFS	Army Flight Following Service	DME	Distance Measuring Equipment
AFFTC	Air Force Flight Test Center	DSN	Defense Switching Network
AGGR	Air to Ground Gunnery Range	ECM	Electronic Counter Measures
AGL	Above Ground Level	ECR	Electronic Combat
ALTRV	Altitude Reservation		Range
ANG	Air National Guard	\mathbf{EW}	Electronic Warfare
ARM	Anti-Radiation Missile	FAA	Federal Aviation Administration
ARTCC	Air Route Traffic Control Center	FAR	Federal Air Regulation
ARU	Airborne Radar Unit	\mathbf{FL}	Flight Level
ASC	Airspace Surveillance Center	FLIP	Flight Information Publication
ATC	Air Traffic Control	GCI	Ground Control Intercept
ATCAA	Air Traffic Control Assigned Airspace	GP	General Planning
ATO	Air Tasking Order	HATR	Hazardous Air Traffic Report
AWACS	Airborne Warning and Control System	I&M	Improvement and Modernization
BFM	Basic Fighter Maneuvers	IASO	Installation Aviation
CAS	Close-Air Support	11100	Safety Officer

Item	Meaning	Item	Meaning	
IAW	In accordance with	POE	Point of Entry	
IFR	Instrument Flight Rules	PPR	Prior Permission	
JPPB LOA	Joint Policy and Planning Board Letter of Agreement	RCC	Required Range Commanders Council	
MOA	Military Operations	RCF	Radar Control Facility	
MOA	Area	RCO	Range Control Officer	
MRU	Military Radar Unit	RDT&E	Research, Development,	
MSL	Mean Sea Level		Test, and Evaluation	
MTR	Military Training Route	ROA	Remotely Operated Aircraft	
NACC	NTC Airspace Control Center	RTB	Return to Base	
NAS	Naval Air Station	RWR	Radar Warning Receiver	
NAWCWD	Naval Air Warfare	SAM	Surface-to-Air Missile	
	Center, Weapons Division	SAR	Special Access Required	
NAWS	Naval Air Weapons	SFC	Surface	
	Station	SRB	Safety Review Board	
NM	Nautical Miles	SUA	Special-Use Airspace	
NMAC	Near Mid-Air Collision Report	TFR	Temporary Flight Restriction	
NOTAM	Notice to Airman	TRACON	Terminal Radar	
NTC	National Training		Approach Control	
NIVID	Center	TW	Test Wing	
NVD	Night Vision Device	TS	Test Squadron	
O&M	Operations and Maintenance	UAV	Unmanned Aerial Vehicle	
OHR	Operational Hazard Report	UHF	Ultra-High Frequency	
OSA	Open Skies Airfield	UNLTD	Unlimited	
OSIA	On-Site Inspection	VFR	Visual Flight Rules	
JOH	Agency		Western Area	
ОТ&Е	OT&E Operational Test and Evaluation		Frequency Coordinator	
POC	Point of Contact			

A-2

Appendix

В

Appendix B: Large Scale Exercise Planning Checklist

This checklist helps planners prepare for a large-scale exercise. The guidance is given as follows:

- B.1 At Least 15 Calendar Days from Operations
- B.2 At 7 Calendar Days from Operations
- B.3 At 3 Working Days from Operations
- B.4 At 1 Working Day from Operations

B.1 At Least 15 Calendar Days from Operations

With at least 15 calendar days until your intended operations, you should be on your way to planning the exercise.

B.1.1 Initiate Planning and Coordination

During initial planning and coordination:

- 1. Assign a single point-of-contact to represent your mission. Forward this information to CCF and other concerned agencies.
- 2. Provide the Exercise Planner with a copy of this checklist and attached quick-reference Users Exercise Planning Checklist. These checklists will help planners ensure they get the required coordination and that they meet all exercise data requirements.
- 3. Prepare the initial plan. This information will be used to prepare a briefing sheet to be distributed to TRACON and R-2508 Complex users. Include:
 - Desired airspace areas and altitudes
 - Date and time periods (and backups, if applicable)
 - Basic scenario with ingress/egress routes, tanking, adversary, and control and communication procedures
 - Other information that pertains to operational requirements (i.e., GCI support)
- 4. Ensure all participants are authorized to operate in accordance with R-2508 Complex operating procedures (see Chapters 2 through 7 of the *R-2508 Complex User's Handbook*).
- 5. Determine frequencies to be used and coordinate with CCF, FAA facilities, and range agencies.
- 6. Coordinate check-in/check-out procedures with appropriate FAA facilities.
- 7. Check for other agencies that may require advance coordination (i.e., FAA ARTCCs, Military representatives to the FAA, Frequency Coordinators). Refer to *R-2508 Complex User's Handbook*.

- 8. Call the range facility early to identify range requirements. Advance notice and information required may vary between scheduling agencies and types of missions. An early call to the appropriate range facility will help.
- 9. Coordinate with CCF and required range agencies for basic exercise and range requirements. Ensure all exercise plan changes are coordinated with appropriate agencies throughout the life of the exercise.
- 10. Coordinate check-in/check-out procedures for the R-2508 Complex in advance with Joshua Approach.
- 11. If determined necessary, send a brief exercise initial plan to the CCF. If revisions are required, revise the plan and brief the CCF or appointed representative.

B.1.2 Preparing the Plan

When preparing the plan, be sure to include the following:

- R-2508 Complex entry/exit points, altitudes, and routing within the Complex
- Check-in/check-out procedures for the R-2508 Complex
- Tanker locations, altitudes, and frequencies
- AWACS/E-2/designated comm. aircraft location, altitude, and frequency. If no AWACS/E-2 is available, designate a communications aircraft.

NOTE: Communications aircraft must request and receive a Complex Clearance from Joshua Approach before entering the R-2508 Complex.

- ECM aircraft positions
- Designated ACM areas
- All exercise frequencies, call signs, and squawks

NOTE: Immediately submit changes to CCF. Last-minute changes to the plan may not be approved due to lack of coordination time.

B.1.3 Tips for Initial Planning and Coordination

Avoid the following when planning the exercise:

- Do not place refueling or other anchor/orbit points too close to Complex boundaries. There are three non-published refueling areas available for use within the Complex (see Figure 4-4).
- Avoid noise sensitive areas, National Parks, and low-altitude routes in these same areas (see Chapter 2 of the *R-2508 Complex User's Handbook*).
- Do not place anchor points in areas of concentrated activities, such as Owens Dry Lake, Saltdale, or the Trona Corridor.

You're planning and coordination will be smoother if you also keep in mind the following:

- Existing restrictions (such as National Park over-flight altitudes) are in place to help preserve our use of the Complex to fulfill missions and to protect other interests in the area. Do not request deviations to existing restrictions.
- Do not expect to receive segregated airspace outside of the internal restricted areas.

- Do not expect to receive clearance for unrestricted ACM. Generally, ACM can be conducted in Owens, Saline, or Panamint (see Figure 4-4).
- Expect transit corridor restrictions to be imposed to allow other users access to the work areas without conflicting with exercise ACM activity.

If the exercise activity centers around:

R-2505/Coso Range: Plan on requesting Isabella, Owens, Saline, and/or Panamint. If Panamint is required, plan to conduct ACM north of 36°08'N and remaining west of Telescope Peak (36°08'N and 117°05'W).

R-2524: Request to have ACM activity in Panamint south of 36°08'N and west of Telescope Peak.

R-2502N (Leach Lake): Request ACM activity in Panamint south of 36°08'N and east of Telescope Peak.

• Call or send a message to the scheduling agencies with jurisdiction over planned use restricted areas/ranges and airspace to validate coordinated requirements.

B.2 At 7 Calendar Days from Operations

Within 7 days of planned operations:

1. Have your exercise representative brief the approved exercise plan in advance to CCF. Invite range and ATC representatives from China Lake ASC, Edwards AFB SPORT, and Joshua Approach, as appropriate.

B.3 At 3 Working Days from Operations

Within 3 working days of your planned operations:

- 1. Finalize the exercise plan by defining operational requirements in the R-2508 Complex. Coordinate this plan with CCF and request any additional assistance needed.
- 2. Brief representatives from each participating unit on exercise procedures prior to their strike/tactics planning.
- 3. Plan to have at least one representative from CCF and appropriate agencies brief participating aircrews on airspace and range procedures and concerns.

B.4 At 1 Working Day from Operations

At least 1 working day before the start of operations, submit final call signs, number and type aircraft, squawks, and changes to CCF.

Changes other than minor (i.e., call sign, number and type aircraft, and time changes) will normally not be accepted after this time.

Appendix C: Mission Planning Checklist

When planning a mission, the mission planner must submit the final form by fax, or e-mail. The mission planner is responsible for ensuring that CCF received the plan.

NOTE: Ensure that the information submitted to CCF is complete and accurate for planning and scheduling the exercise. The better you plan, the fewer problems exercise aircraft will likely encounter.

On the form, include the following:

- 1. Point of Contact / Mission Planner name and phone number (DSN and commercial).
 - Identify method of contact (fax number, message address, or e-mail).
 - If POC will not be consistently available, list alternates with corresponding contact information.
- 2. Airspace requirements.

Identify:

- Dates and Times (indicate "Z" [ZULU] or "L" [LOCAL])
- MOAs/ATCAAs and Restricted areas (if for transition only, state "transition only")
- Altitudes requested
- Tanker areas/tracks for use in or in vicinity of the Complex
- Canned routes, MTRs, and/or entry/exit fixes for ingress/egress

EXAMPLE: 01 JAN 02

R-2508/Isabella/Panamint, 1600–1730 (Z), 0–FL350

R-2524 (SV), 1945-2115 (Z), 0-FL240

R-2515 (GT), 2030–2200 (Z), 0–FL180, Transit only

Isabella Refueling Area (ARISB), 1500–1615 (Z), FL210–FL250

Ingress / Egress: CHADS / ROSIE

- 3. Alternate dates and times requested.
- 4. Number and type aircraft. List separately by area if not applicable to all areas. Include departure/arrival airports for aircraft.
- 5. Mission Title (i.e., JTFX 96-3) and Activity Description. Specify all activities that apply; i.e., tanking, AIC, ACM, bombing, terrain following. Also, answer the following questions:
 - ECM? If yes, specify:

Passive (chaff) or active (jamming)

Intended areas and times for use*

• Comm Ship? If yes:

State type of aircraft and planned orbit location (even if outside of the Complex).

Briefly describe the communication scenario i.e., AWACS will keep adversaries on discrete and strike will check in on range frequency.

List Comm Ship POC and phone number, if other than the Mission Planner.

If the Comm Ship is an AWACS or ARU, separate coordination requirements apply. The POC must directly deal with CCF.

- ACM? If yes, identify adversary aircraft and CAP points (areas and altitude).
- Planned frequency use*

Identify any discrete frequencies planned for use in the Complex and requirements for monitoring (see *R-2508 Complex User's Handbook* for inactive/active monitoring).

NOTE: Unless special comm. ship coordination is approved for check-in and/or checkout, individual flights must contact Joshua Approach for ingress/egress on appropriate ATC frequency.

For range use, list planned range frequencies. State if more than one range frequency is needed for simultaneous use (versus just a backup frequency).

Identify special requirements for frequency coordination. For example, if all Complex ops requested to be worked on one or more discrete or range frequencies, specify what you are asking for. Do not assume that listing frequencies alleviates the need to change frequencies. You must coordinate specifically between affected agencies for use of a single frequency or a set of frequencies.

This request does not relieve the Mission Planner of responsibility to coordinate frequency/ECM requirements through appropriate Frequency or Spectrum Managers

- Pre-Coordinated Squawks? For JCS large-scale exercises, Mode 3 codes may be assigned by HQ NORAD. Pre-assigned NORAD discrete codes may be obtained by message at least 30 days before STARTEX, addressed to: HQ NORAD PETERSON AFB CO//J3OG//
- Supersonic Flight? Refer to *R-2508 Complex User's Handbook* for the policy on shared-use airspace. Expect specific approval for range operations.
- Additional Requirements? Identify flight plans (RTB or NID, VFR or IFR egress), special routing information, GCI (specify requirements), requests for additional briefing material/support.

6. Specific Range (Internal Restricted Area) Requirements.

• Range (SV, Baker, George, Coso, Charlie Airfield)

Number and type aerial targets

Number and type delivery maneuvers (state if captive)

Number and type of ordnance for each aircraft (GM-MK/Mod guidance and W/H sections). State if live or inert.

Instrumentation requested
Impact information requested

Aircraft, ground, ordnance positioning requirements

• Additional range requirements

Laser? If yes, describe by range.

Supersonic Operations? If yes, state reason for requirement.

Any other special activities planned or additional services needed?

- 7. Describe mission Concept of Operations, Special Instructions, and/or Mission Scenario as it applies to the R-2508 Complex. Provide CCF with the Air Tasking Order (ATO) and aircraft call signs immediately upon issuance.
- 8. Describe contingency plans and scenario changes due to loss of tanker or AWACS support. Will one of the mission aircraft act as a Comm ship? Routing coordination for: (insert mission title)

Appendix D: R-2508 Situation Report

R-2508 SITUATION REPORT		DATE RECEIVED:	
FROM: (OPTIONAL)		Coordinating Facility, dwards AFB CA 93524-8090 X: DSN 527-4798	DATE OF REPORT:

This form is intended for the reporting of circumstances/services that enhance or degrade the users' mission within the R-2508 Complex. It may be used by aircrews or controllers to submit any constructive information to improve the safety and efficiency of aviation operations in the R-2508 Complex. Identification of the drafter is optional. This form will Not be used to replace reporting of situations that require submission of Hazardous Air Traffic reports (HATR), Operational Air Hazard Reports (OHR), or Near Mid-Air Collision (NMAC) reports. This report should be submitted within 5 days of the incident to ensure availability of the data necessary to analyze the reported situation. The information contained on this form is for MILITARY OFFICIAL USE ONLY and will be used for the exclusive purpose of improving safety and operations within the R-2508 Complex. No punitive or disciplinary action will be taken as a result of statements made on this form.

DATE/TIME SITUATION OCCURRED:	LOCATION SITUATION OCCURRED:
CALLSIGN(S) / TYPE AIRCRAFT:	OTHER AIRCRAFT INVOLVED:
FREQUENCY(IES):	OTHER CALL SIGN(S) IF KNOWN:
ALTITUDE:	CONTROLLING AGENCY:

NARRATIVE: (Be as complete as possible. Include recommendations to prevent reoccurrence. Add additional sheets as necessary.)